Identification of quality of irrigation water Danda Besar Swamp Irrigation Area in Barito Kuala District, South Kalimantan, Indonesia

by Ahmad Saiful Haqqi

Submission date: 31-Mar-2023 08:19AM (UTC+0700) Submission ID: 2051542500 File name: Maya_Amalia_Prosiding_Scopus_Q4_2022.pdf (821.29K) Word count: 3792 Character count: 19405

IOP Conference Series: Earth and Environmental Science


PAPER · OPEN ACCESS

Identification of quality of irrigation water Danda Besar Swamp Irrigation Area in Barito Kuala District, South Kalimantan, Indonesia

To cite this article: S R Noorsaly et al 2022 IOP Conf. Ser.: Earth Environ. Sci. 999 012012

View the article online for updates and enhancements.

You may also like



- OI spill contingency plan (OSCP) by environmental sensitivity index (ESI) halysis at East Barito District. South Barito District and Kapuas District (Tamiang Layang, Buntok and surrounding area), Central Kalimantan Province Undang Hernawan and Rahayu Kusuma Bisdianto
- River water quality modelling in Barito watershed

R S B Waspodo and M I Sahana

The Electrochemical Society Advancing solid state & electrochemical science & technology

242nd ECS Meeting Oct 9 – 13, 2022 • Atlanta, GA, US Submit your abstract

Abstract submission deadline: April 8, 2022

Connect. Engage. Champion. Empower. Accelerate.

MOVE SCIENCE FORWARD

This content was downloaded from IP address 133.49.47.100 on 31/03/2022 at 02:54

doi:10.1088/1755-1315/999/1/012012

Identification of quality of irrigation water Danda Besar Swamp Irrigation Area in Barito Kuala District, South Kalimantan, Indonesia

S R Noorsaly^{1,*}, M Yuichiro^{2**}, M A Achyadi^{3,***}

¹Department of Civil Engineering, Graduate school of Science and Engineering, Saga University, Japan

²Lecturer of Civil Engineering Department, Faculty of Science and Engineering, Saga University, Japan

³Lecturer of Civil Engineering Department, Engineering Faculty, Lambung Mangkurat University, Indonesia

E-mail: *21737901@edu.cc.saga-u.ac.jp **sk9822@cc.saga-u.ac.jp ***m.amalia@ulm.ac.id (corresponding author)

Abstract. Danda Besar Swamp Irrigation Area (SIA) is located in Danda Jaya Village in Rantau Badauh District, Barito Kuala Regency, South Kalimantan Province, Indonesia. It is one of tidal swamp reclamation where tidal fluctuation of Barito River affects to the hydrological condition. Danda Besar SIA has potential agricultural land about 2,200 ha, and the productivity of paddy field was only 2 ton/ha in average for each time planting year. Two ton/ha is too low productivity due to problem of water quality in irrigation canal. However, fundamental information for the management of water quality of irrigation, monitoring data of water quality, is not measured yet. This fundamental research was conducted to identify and analyze condition of irrigation water quality. The field survey was carried out in dry months, May and June 2021 at primary canal, secondary canal, tertiary canal and pond. The final result for 6 parameters of the 4 locations (primary canal, secondary canal, tertiary canal and pond) showed there were 3 parameters (TDS, DO, and Sulfate (SO₄²⁻)) fulfill the class II standard, meanwhile there were 3 parameters (pH, Iron (Fe) and BOD) not fulfill the class II standard according to Government Regulation No. 22 year 2021 regarding Implementation of Environmental Protection and Management. The high content of Iron (Fe) and low content of pH recorded in all water sources should be addressed with urgency since this phenomenon as a result of pyrite oxidation affect to pH condition and may cause the low productivity of paddy field.

Keywords: Swamp Irrigation, water irrigation quality properties, low pH, Danda Besar



Content from this work may be used under the terms of the Creative Commons Attribution 3.0 licence. Any further distribution of this work must maintain attribution to the author(s) and the title of the work, journal citation and DOI. Published under licence by IOP Publishing Ltd 1

SCEER-2021

999 (2022) 012012

1. Introduction

1.1 Study Area

In Indonesia, swamp area spread throughout the country. There are around 33.4 million ha of swamp area in more than 17 provinces [1]. Which spread in Sumatera Island \pm 12.93 million ha, Java Island \pm 0.90 million ha, Kalimantan Island \pm 10.02 million ha, Sulawesi Island \pm 1.05 million ha, Maluku Island and North Maluku Island \pm 0.16 million ha, and Papua Island \pm 9.87 million ha [2].

Java Island is an island with the biggest population in Indonesia, about 60% of the 225 million Indonesia population. Hence, Java Island become the center of national rice supply, but there are a lot of rice fields has been changed to be industrial areas and road construction. Consequently, Indonesia government tried to find other potential locations for rice field cultivation. Government expects swamp land can be utilized optimally to be productive rice field due to increasing demand for sustainable food production [3]

In Kalimantan Island especially, there are 1,052,208 ha of reclaimed swamp tidal area, and only 491,845 ha already utilized for paddy field, farm, pond, etc. [4]. Until now, the utilization of tidal swamp land is not optimal and the average rice production is only 1-2 tons/ha. This is due to low soil fertility, high soil acidity, high iron content, and also the water system network does not exist or has not been operated properly [5].



Figure 1. Location of study area [6]

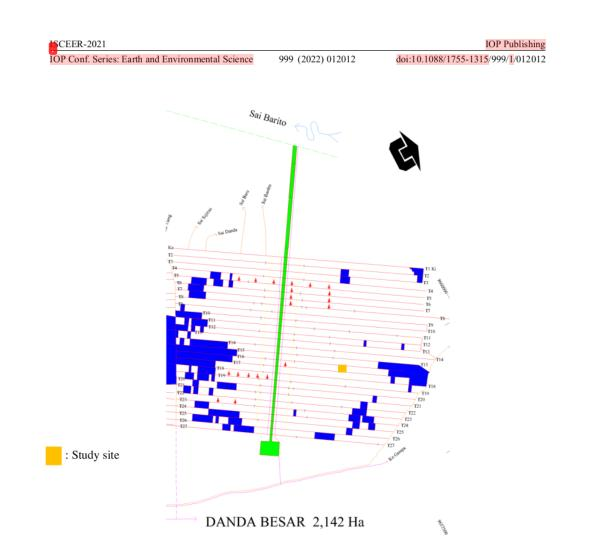


Figure 2. Danda Besar Swamp Irrigation Area [7]

The location of study area is given in Figure 1. Danda Besar Swamp reclamation network is one of tidal swamp reclamation where tidal fluctuation of Barito River affects to the hydrological condition. Administratively, Danda Besar Swamp Irrigation Area (SIA) included in Danda Jaya Village in Rantau Badauh District, Barito Kuala Regency, South Kalimantan Province. Danda Besar SIA has potential swamp land about 2,200 ha. Productivity of tidal swamp in Danda Besar is still low. Average rice production in this area was only 2 ton/ha with one time planting a year [7].

This fundamental research was conducted to identify and analyze conditions of irrigation water quality.

1.2 Water Quality

Swamp land areas consist mostly of acid sulphate soils, which have problem such as waterlogging, tidal flooding, low bearing capacity and presence of pyrite [8]. Acidity in acid sulphate soil is often produces by the oxidation of pyrite buried in deeper layers of soil [9]. Under reductive conditions, pyrite can result in high solubility of toxic substances such as Fe^{2+} , H_2S , CO_2 and other organic acid contents. Pyrite concentration control is the most important in the irrigation tidal water management system. High

CEER-2021			IOP Publishing
	IOP Conf. Series: Earth and Environmental Science	999 (2022) 012012	doi:10.1088/1755-1315/999/1/012012

concentration of Al and Fe are main problem in the rice field production not only tropical area, but also sub-tropical area. Approximately, about 4 million ha rice field in the world influenced by Al and Fe toxicity, decreasing rice production up to 30-60% and crop failure is the worst [10]. Farmers have traditionally applied lime or other chemical neutralizers such as rock phosphate to reduce soil acidity, which has proven to be effective and practical [11].

The study by Imanudin et al [12] result that to overcome water quality problem in a tidal swamp land where acidity is considerably high, can be solved by applying passive technology through improvement of biological process at the canal bed and the water surface. To increase water pH and decreasing Fe, ameliorant substances used such as phytoremediation by planting water hyacinth on surface of water, conblock construction at the canal base using mixture of sand-cement-lime-rice-straw ash with volume ratio of (2:2:1:3) showed significant effect in increasing pH of water.

Low phosphorus (P) availability and high Fe concentration are the dominant characteristic of acid sulphate soils in swamp land area. To obtain favourable for rice production, optimum agricultural management practices are required to leach the excess of Fe^{2+} and to prevent or minimize loss of P from soil. The experiment conducted by using rice straw on leaching of Fe and loss of P in an acid sulphate soil. The results showed that RS application was effective in preventing P loss from the soil at 6 weeks after planting (WAP) and decreased the pH of leachate [13].

2 Methodology

2.1 Water sampling

This research was carried out from May to June 2021 during dry season (according to Oldeman Climate Classification) which the monthly rainfall was under 100 mm/month. Water samples were collected from 4 areas, primary canal, secondary canal, tertiary canal and pond in Danda Besar SIA as presented in Figure 2. Five litter of water sample of each areas obtained to measure 6 parameters, those are TDS (Total Dissolved Solid), DO (Dissolved Oxygen), Sulfate (SO4²⁻) concentration, Iron (Fe) concentration, pH level, and BOD (Biological Oxygen Demand). The water quality testing method and reference is written in Table 1. Water samples were analysed in Laboratory of Environmental Research Center in Lambung Mangkurat University.

Parameter	Testing method	Reference
TDS	Conductometric	
DO	Iodometric (Azide Modification)	INS (Indonesian National Standard) 06.6989.14.2004
Sulphate	Turbidimetric	INS (Indonesian National Standard) 06.6989.20.2004
Fe	Atomic Absorption Spectroscopy	INS (Indonesian National Standard) 06.6989.4.2009
pН	pH meter	INS (Indonesian National Standard) 06.6989.11.2004
BOD	Titrimetric	INS (Indonesian National Standard) 06. 6989.72.2009

4

Table 1. Water quality testing method

CEER-2021		IOP Publishing
IOP Conf. Series: Earth and Environmental Science	999 (2022) 012012	doi:10.1088/1755-1315/999/1/012012

2.2 Water quality standard and classification

In this research, water samples were measured using physical-chemical and biological parameters for quality standard according to Indonesia Government Regulation No. 22 year 2021 [14]. Determination of water quality classification based on the allocation is given in Table 2 and parameter range for each class is given in Table 3.

Table 2. Water quality classification

Class	Allocation
Class I	Drinking water
Class II	Water recreation, freshwater fish farming, livestock, and agriculture
Class III	Freshwater fish farming, livestock, and agriculture
Class IV	Agriculture

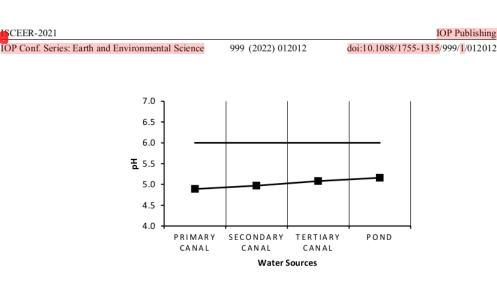
Table 3. Water quality standard No Parameter Unit Class I Class II Class III Class IV Remarks not applicable for TDS 1000 1000 1000 2000 1 mg/L estuary 2 DO mg/L 6 4 3 1 minimum requirement 3 Sulphate mg/L 300 300 300 400 not applicable for peat 4 pН 6-9 6-9 6-9 6-9 water (based on natural condition) 5 Iron (Fe) 0.3 mg/L ---BOD 2 3 6 12 6 mg/L

3 Result and discussion

3.1 Water quality characterization

3.1.1 рН

The pH value in Danda Besar SIA recorded in range 4.89 to 5.16 based on Figure 3. All of the values are not acceptable within the threshold of Government Regulation no.22/2021 value of 6-9. The pH value indicate how acidic or basic water is. The pH value = 7 is being neutral and pH less than 7 indicate acidity, meanwhile pH more than 7 indicate base. During dry season ground water level decrease below pyrite position within soil, and pyrite that are exposed to air will be oxidated. Pyrite oxidation release some toxic acid substances; thus, it lowers the pH value. According to [3] explained that pH value may decline to 3 in every pyritic horizon that are exposed to air, which is the pH value of 3 is extremely low.

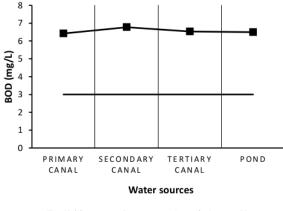


Field Government Regulation no. 22

Figure 3. The pH value of Danda Besar SIA in dry season

3.1.2 DO (Dissolved Oxygen)

Dissolved oxygen parameter denotes the amount of oxygen present in water. Dissolved oxygen in water plays a very important role in the process of absorption of food by organism in the water. Commonly, DO in channel of agriculture field tends to be higher due to photosynthesis by algae. Considering Indonesia is tropical country, there are a lot of solar energy and water is suitable for cultivation of algae. According to Ferdinandiaz et al [15] algae grow properly in DO concentration more than 2 mg/L. However, Pratiwi et al [16] confirmed that a good dissolved oxygen concentration above 6.3 mg/L. High oxygen levels describe good and unpolluted water quality, otherwise low implies poor and polluted water quality. Decreasing DO levels may be caused by domestic and industrial waste entering the waters [17]. According to Figure 4, the DO value of Danda Besar SIA in dry season ranges from 4.7 to 4.8 mg/L. This value is suitable for class II, III and IV water designation according to Government Regulation No. 22/2021 which is water can be utilized to irrigate corps due to dissolve oxygen content of 4.7 - 4.8 still adequate for growth of organism.



Field Government Reggulation no. 22

Figure 4. The DO value of Danda Besar SIA in dry season

SCEER-2021

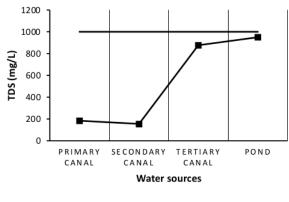
IOP Conf. Series: Earth and Environmental Science

999 (2022) 012012

IOP Publishing doi:10.1088/1755-1315/999/1/012012

3.1.3 TDS (Total Dissolved Solid)

Total dissolved solid (TDS) is a term used to describe the organic matter present in solution in water. As presented in Figure 5, TDS value range from 155 to 950 mg/L in all areas. This value indicates that TDS in dry season is still accordance with the required quality standards Government Regulation No.22/2021 which are still below 1,000-2,000 mg/L. The TDS value showed that in tertiary canal and pond were found quite much amount of organic matter. This phenomenon probably caused by strong water stagnant in the irrigation water due to irrigation system that unreliable. According to Salmani et al [18] TDS concentration is strongly influenced by water flow. Waste disposed from industrial activities affects the TDS value [19].



Field Government Regulation no. 22

Figure 5. The TDS value of Danda Besar SIA in dry season

3.1.4 BOD (Biological Oxygen Demand)

The BOD value of Danda Besar SIA in dry season are relatively high in all areas, highest level of BOD is in secondary canal 6.77 mg/L and the lowest is in primary canal 6.42 mg/L based on Figure 6. This value only suitable for class III water designation which is water can be utilized to irrigate corps according to Government Regulation No. 22/2021. BOD implies the amount of dissolved oxygen needed by microorganisms to decompose or decompose organic matter under aerobic conditions [20]. Considering with the result of pH, BOD was evaluated underestimated due to prevention of biochemical reaction by low pH.



IOP Conf. Series: Earth and Environmental Science 999 (2022) 012012

IOP Publishing

doi:10.1088/1755-1315/999/1/012012

8 7 6 5 4 3 2 1 0 PRIMARY SECONDARY TERTIARY CANAL SECONDARY TERTIARY POND Water sources

Figure 6. The BOD value of Danda Besar SIA in dry season

3.1.5 Iron (Fe)

As presented in Figure 7, concentration of Iron (Fe) recorded in the water sources sample ranged between 0.122 and 0.142 mg/L. All of the values are not acceptable within the threshold of Government Regulation no. 22/2021 value of 0 mg/L for the class II, III and IV. High concentration of Fe could be a problem to vegetable production, and in excess could compete with other nutrients like phosphorus [21]. Oxidation of pyrite generates sulfuric acid that dissociate to release H⁺ in the water and responsible for the steep drop of pH. According to Zeng et al [22] reaction of decreasing pH is related to dissolution and precipitation of Pyrite, which component is Iron and hydrogen sulphide. Hence, higher concentration of Iron (Fe) is lower concentration of pH. Meanwhile in this investigation, this result can not indicate relationship between concentration and pH clearly.

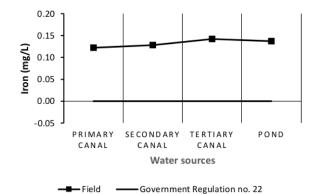


Figure 7. The Iron (Fe) value of Danda Besar SIA in dry season

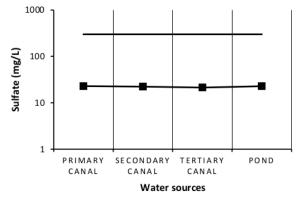
SCEER-2021

IOP Conf. Series: Earth and Environmental Science

999 (2022) 012012

3.1.6 Sulphate (SO₄²⁻)

Concentration of SO₄²⁻ recorded quite constant in all water sources sample ranged between 21.3 to 22.9 mg/L based on Figure 8. Observation of SO₄²⁻ content in Danda Besar SIA during dry season is still in accordance with Government Regulation No. 22/2021, which are still below 300 mg/L. Due to oxidation of pyrite, the organic acid from peat and acid sulfate soil might have reacted with organic matter as well as soil mineral and release Fe²⁺, SO₄²⁻, and H⁺, remarkably in tropical areas where conditions were favorable for weathering.



-E Field Government Regulation no. 22

Figure 8. The SO4²⁻ value of Danda Besar SIA in dry season

4 Conclusion

The current study was conducted in Danda Besar SIA to identify and analyzed water quality condition. The values of TDS, DO, and Sulphate (SO_4^{2-}) were within the threshold of class II water classification according to Government Regulation of Indonesia No. 22/2021. Meanwhile, the value of BOD was only suitable for class III which is water can be utilized to irrigate corps. The high content of Iron (Fe) and low content of pH recorded in all water sources should be addressed with urgency since these phenomena were pointed out that Fe contained in soil of paddy field as a result of pyrite oxidation affect to pH condition and may cause the low productivity of paddy field. A method to solve this problem using alkaline source like lime or calcium hydroxide (Ca $(OH)_2$) have been suggested. However, it is not discussed yet based on material balance. Therefore, behavior of ion in soil and water has to be clarified to grasp material balance of iron. Overall, the further research should be carried out to enhance paddy field production by improving quality of water irrigation.

References

- Directorate of Irrigation and Swamps 2012 Swamp Tree (Jakarta, Directorate General of Water Resources, Ministry of Public Works)
- BBSDLP 2014 Indonesia's agricultural land resources, area, distribution and potential availability (Bogor: Technical Report Number Center for Research and Development of Agricultural Land Resources)

ISC	CE	E	R-	20)2	1

IOP Conf. Series: Earth and Environmental Science 999 (2022) 012012

doi:10.1088/1755-1315/999/1/012012

- [3] Anda M, Siswanto A B, and Subandiono R E 2008 Properties of organic and acid sulfate soils and water of a reclaimed tidal backswamps in central Kalimantan, Indonesia Geoderma 149 54-65
- [4] Haryono M, Noor M, Sarwani and Syahbuddin H 2013 Swamplands: Research and Development 2nd ed (Jakarta: IAARD Press) p 102
- [5] Koesrini, Saleh M, Thamrin M 2018 Agronomic adaptation of superior rice varieties Inpara on tidal swamp land *Journal of Food Crops Agricultural Research* 2(2) 77-83
- [6] Anonymous, Indonesia Map, Retrieved September 29 2021 from <u>https://www.kibrispdr.org/dwn-</u> 2/siluet-peta-indonesia.html
- [7] DCC consultant 2007 Final Report on the Need for Facilities and Infrastructure Supporting the Water Management Network System in Tidal Swamps
- [8] Andriesse W 1993 Acid sulphate soils: diagnosing the illness In: Dent, D.L., Van Mensvoort, M.E.F. (Eds.), Selected Papers of the Ho Chi Minh City Symposium on Acid Sulphate Soils, vol. 53. ILRI Publication, Wageningen, The Netherlands, pp. 11–29.
- [9] Glover F, Whitworth K L, Kappen P, Baldwin D S, Rees G N, Webb J A and Silvester E 2011 Acidification and buffering mechanisms in acid sulfate soil wetlands of the Murray-Darling Basin, Australia *Environmental Science & Technology* 45 2591–2597
- [10] Alwi M and Hairani A 2018 Al and Fe poisoning in rice plants in acid sulphate tidal swamp land and efforts to overcome them In Masganti et al. (Eds). Swampland Technology Innovation Supports Food Sovereignty pp 13-35.
- [11] Von Willert F J and Stehouwer R C 2003 Compost, limestone, and gypsum effects on calcium and aluminum transport in acidic minespoil *Soil Science Society of America Journal* 67 778– 786
- [12] Imanudin M S, Bakri, Armanto E, Indra B and Ratmini S N P 2018 Land and water management option of tidal lowland reclamation area to support rice production (a case study in delta sugihan kanan of south sumatra indonesia) *Journal of Wetlands Environmental Management* 6 (2) 93–111
- [13] Fahmi A, Radjagukguk B, and Purwanto B H 2012 The leaching of iron and loss of phosphate in acid sulphate soil due to rice straw and phosphate fertilizer application *J. Trop. Soils* 17 No. 1 19-24
- [14] Indonesia Government 2021 Government Regulation No. 22/2021 regarding Implementation of Environmental Protection and Management
- [15] Ferdinandiaz R, Harahap S and Budijono 2017 The effectiveness of sago liquid waste as nutrient of Chlorella sp. culture in the peat water media *JOM fisheries and marine science* **4** (1)
- [16] Pratiwi E D, Koenawan C J, and Zulfikar A 2015 The relationship of plankton abundance to water quality in malang rapat waters bintan regency, riau islands province J. UMRAH
- [17] Hidayah I, Januar H I, Dwiyitno, and Prihantini N B 2021 Seasonal and spatial water pollution status at the rivers estuaries in cirebon region Squalen Bulletin of Marine and Fisheries Postharvest and Biotechnology
- [18] Salmani M H and Jajaei E S 2016 Forecasting models for flow and total dissolved solids in Karoun river-Iran Journal of Hydrology 535 148–159. <u>https://doi.org/10.1016/j.jhydrol.2016.01.085</u>
- [19] Rohmawati S M, Sutarno S, and Mujiyo M 2016 Quality of irrigation water in industrial area Kebakkramat District, Karanganyar Regency *Caraka Tani: Journal of Sustainable Agriculture* 31(2) 108 <u>https://doi.org/10.20961/carakatani.v31i2.11958</u>
- [20] Widodo T, Budiastuti M T S, Komariah 2019 Water Quality and Pollution Index in the Grenjeng River, Boyolali Regency, Indonesia. Caraka Tani: Journal of Sustainable Agriculture 34(2)

ISCEER-2021		IOP Publishing
IOP Conf. Series: Earth and Environmental Science	999 (2022) 012012	doi:10.1088/1755-1315/999/1/012012

 150-161
 URL:
 https://jurnal.uns.ac.id/carakatani/article/view/29186
 DOI:

 http://dx.doi.org/10.20961/carakatani.v34i2.29186
 DOI:
 DOI:

- [21] Kadyampakeni D, Appoh R, Barron J, Acheampong E B 2018 Analysis of water quality of selected irrigation water sources in northern Ghana Water Science & Technology Water Supply 18.4
- [22] Zeng S, Li J, Schumann R, and Smart R 2013 Effect of pH and dissolved silicate on the formation of surface passivation layers for reducing pyrite oxidation J. CWEE 2 50-55

Identification of quality of irrigation water Danda Besar Swamp Irrigation Area in Barito Kuala District, South Kalimantan, Indonesia

ORIGINALITY REPORT



Mawardi, B H Sunarminto, B H Purwanto, P Sudira, T Gunawan. "Relationship of Fe distribution with rice cultivation system in the Barito River Region", IOP Conference Series: Earth and Environmental Science, 2021 Publication

Exclude quotes	Off	Exclude matches	< 2%
Exclude bibliography	On		