# Assessment of polycyclic aromatic hydrocarbons (PAHs) contamination in surface soil of coal stockpile sites in South Kalimantan, Indonesia

by Bambang Joko Priatmadi

Submission date: 03-Dec-2022 06:26PM (UTC+0700) Submission ID: 1970121531 File name: Assessment\_of\_polycyclic\_aromatic\_hydrocarbons\_PAHs.pdf (1.08M) Word count: 6530 Character count: 31523



# Assessment of polycyclic aromatic hydrocarbons (PAHs) contamination in surface soil of coal stockpile sites in South Kalimantan, Indonesia

Andy Mizwar 💿 • Bambang Joko Priatmadi • Chairul Abdi • Yulinah Trihadiningrum

Received: 22 October 2015 / Accepted: 3 February 2016 © Springer International Publishing Switzerland 2016

Abstract Concentrations, spatial distribution, and sources of 16 polycyclic aromatic hydrocarbons (PAHs), listed as priority pollutants by the United States Environmental Protection Agency (USEPA), were investigated in surface soils of three different coal stockpile, agricultural, and residential sites in South Kalimantan Province, Indonesia. Total PAHs concentration ranged from 4.69 to 22.67 mg kg<sup>-1</sup>-dw. PAHs concentrations in soil of coal stockpile sites where higher than those in agricultural and residential soil. A complex of petrogenic origin and pyrolytic sources was found within the study area, as suggested by the isomeric ratios of PAHs. The results of principal component malysis and multiple linear regressions (PCA/MLR) showed that three sources contributed to the PAHs in the study area, including biomass and coal combustion (48.46 %), raw coal (35.49 %), and vehicular emission (16.05 %). The high value of total benzo[a]pyrene equivalent concentration (B[a]Peq) suggests that local residents are exposed to a high carcinogenic potential.

A. Mizwar Y. Trihadiningrum Department of Environmental Engineering, Institut Teknologi Sepuluh Nopember, Surabaya, Indonesia

A. Mizwar (⊠) · C. Abdi Department of Environmental Engineering, Lambung Mangkurat University, Banjarmasin, Indonesia e-mail: andy.mizwar@gmail.com

B. J. Priatmadi Department of Agroecotechnology, Lambung Mangkurat University, Banjarmasin, Indonesia

Published online: 09 February 2016

Keywords Coal · PAHs · Petrogenic · Pyrolytic · South Kalimantan · Stockpile

# Introduction

Polycyclic aromatic hydrocarbons (PAHs) are a group of environmental organic pollutations consisting of two or more fused aromatic rings in a variety of structural configurations (Haritash and Kaushik 2009; Antizar-Ladislao et al. 2004). They are widely known for their strong toxic, carcinogenic, and mutagenic impact to human health (Ray et al. 2008; Wangat al. 2010a). From several hundred different PAHs, 16 compounds have been listed as priority pollutants by the United States Environmental Protection Agency (16 USEPA-PAHs) (USA-EPA 2015; Achten and Hofmann 2009). Seven of these pollutants have been classified as probable human carcinogens (7 CPAHs) by the International Agency for Research on Cancer (Lee and Vu 2010).

Various sources of PAHs associated with fossil fuels have been reported in the literature. Incomplete combustion of fossil fuels (pyrolytic origin) is considered as the major anthropogenic source of PAHs in the environment, whereas the natural source of PAHs (petrogenic origin) is related to native PAHs in fossil fuels (Achten and Hofmann 2009). However, the petrogenic PAHs in the environment can also be derived from anthropogenic activities, such as coal mining and oil spills (Ahrens and Morrisey 2005; Short et al. 2007). Focusing on coalmining activities, the coal native PAHs can be released to the environment during coal mining, processing,

hauling, and stockpiling operations (Pies et al. 2007; Ahrens and Morrisey 2005). The level and pattern of PAHs in coals and its combustion products depend on the coal rank, coal origin, and combustion conditions (Ribeiro et al. 2012; Stout and Emsbo-Mattingly 2008; Wang and Liu 2015).

Some earlier publications have reported the PAHs contamination in soil of coal mining (Liu et al. 2012; Wang et al. 2010a) and coal waste dump areas (Sun et al. 2009; Ribeiro et al. 2012). However, the levels of PAHs contamination in the environment surrounding coal stockpile sites have not been studied in many coalmining districts. Therefore, the objective of the present study was to determine the concentration, distribution, and composition of 16 USEPA-PAHs in surface soils of coal stockpile and its surrounding areas (agricultural and residential). In addition, the primary sources and risk assessment of PAHs are discussed.

## Materials and methods

# Study area and samples collection

South Kalimantan, one of the five Indon 2 ian provinces in Borneo Island, is the most important coal-producing bases in Indonesia. The coals in South Kalimantan are mostly sub-bituminous in rank with bituminous coal in some areas. Nas and Hidartan 2010; Riswandi 2008), which are mainly used for power generation and for industrial boilers. As a consequence of the intensive coal-mining activities in the last 25 years, there are 813 coal stockpile sites in South Kalimantan (ESDM 2012), and some of them have been abandoned without adequate environmental treatment. These areas potentially have significant PAHs contamination.

Three different coal stockpile sites in South Kalimantan Province, Indonesia (Fig. 1) were selected for this study. Site-1 (Sp-1) is located very close to the coal haul road in Tapin coal-mining district and near (<500 m from) a residential area (Rs-1) and agricultural land (Ag-1). This site occupies an area of about 2 ha, and it has been abandoned without any reclamation for longer than 5 years. Site-2 (Sp-2) is located in the Kintap coal-mining field in Tanah Laut regency with an area of approximately 3.8 ha. This site has been abandoned for more than 3 years with land revegetation performed sporadically in some parts. An agricultural (Ag-2) and residential (Rs-2) area lies approximately 500 and

Springer

750 m from the coal stockpile site, respectively. Site-3 (Sp-3) is located in the Sungai Danau coal-mining field in Tanah Bumbu regency. This active coal stockpile site is very small if compared with the other coal stockpile sites (it occupies approximately 0.5 ha). This site is located quite far (>1000 m) from residential (Rs-3) and agricultural (Ag-3) areas.

Surface soil samples (5–20 cm) were collected in March 2015. Eight to ten soil sub-samples were collected at each sampling point by grab sampling. Especially in coal stockpile, the soil samples were collected in soil surface around coal stockpile sites, not in coal piles. After removal of stones and large particles, those soil sub-samples were mixed to make nine composite samples. The composite samples (weighing 2 kg each) were placed in polyet glene bags and transported to the laboratory. The soil samples were stored at 0–4 °C until the chemical analysis was done.

#### Samples extraction and cleanup

Before analysis, the soil samples were air-dried and homogenized by passing through a 2-mm sieve. Approximately 40 g of soil samples were extracted by the Soxhlet extraction method with 120 mL dichloromethane (Marck, Germany) for 8 h. Activated copper pieces were added for desulfurization. The extract was transferred to a rotary evaporator and pre-concentrated to a volume of 1 mL.

The concentrated extract was cleaned up using alumina chromatographic column with 4 g alumina oxide (Sigma-Aldrich type WB-5 basic, USA). The cleaned extract was then separated and fractionated using silica chromatographic column with 4 g silica gel (Merck, Germany). The fraction containing PAHs was eluted with 5 mL of methylene dichloride–hexane mixture  $(1:1 \nu/\nu)$  and then evaporated to 1 mL in a water bath. Prior to analysis by gas chromatography–mass spectrometry (GC-MS), 1 mL of the solution of Semivolatile Internal Standards Mix (naphthalene-d<sub>12</sub> and perylene-d<sub>12</sub>) was added to the sample.

# Analysis of PAHs and quality assurance/quality control

Sample analysis was performed on a Hewlett-Packard (HP) Series II gas chromatograph coupled with the HP 5989 mass spectrometer (Hewlett-Packard, USA), using electron ionization in the selected ion monitoring mode. Environ Monit Assess (2016) 188:152

Page 3 of 9 152

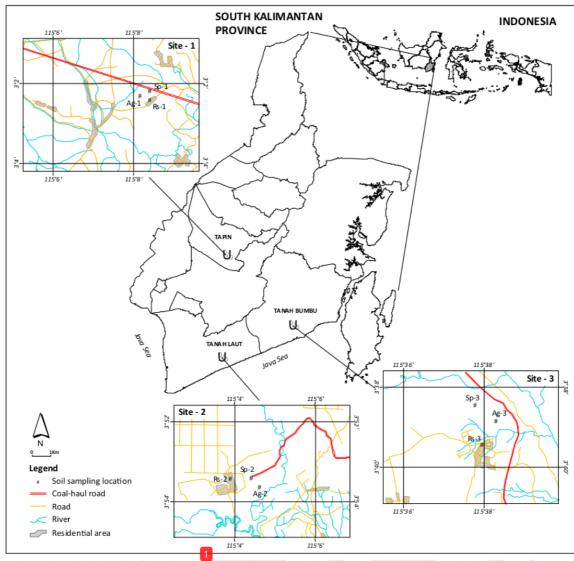


Fig. 1 Sampling location of surface soil (Sp—a representative coal stockpile soil; Ag—a representative agricultural soil; Rs—a representative residential soil)

Information about the analyzed PAHs, along with the quantification and confirmation ions from their mass spectra, is listed in prevajous work (Mizwar and Trihadiningrum 2015). Chromatographic resolution is achieved with a 30 m  $\times$  250 µm DB-5 capillary column which has a 0.25-µm film thickness. The carrier gas was helium at a flow rate of 1 mL/min. The temperature of the injection port was 300 °C, and transfer line was 290 °C. The quantitative analysis was done by internal calibration method, and PAHs identification was performed by comparison of their retention time with standards.

Analytical methods were checked for the precision and accuracy. All samples were analyzed in triplicate to obtain the average level. Replicate analyses gave the relative standard errors less than 15 %. The <u>Pocedural blank was determined by</u> going through the extraction and cleanup procedures using glass beads instead of soil sample. The results indicated that they were generally low and posed no problem to the analytical quantification. The recovery efficiency was checked by analyzing soil samples spiked with known amount of

Environ Monit Assess (2016) 188:152

PAHs standard. The spiked test showed that the recoveries of 16 USEPA-PAHs were from 80 to 95 %.

# Results and discussion

# Concentration and distribution of PAHs in surface soils

The levels of the 16 individual PAHs analyzed as well as the sum of these 16 the EPA-PAHs ( $\sum_{16}$ PAHs) and 7 CPAHs ( $\sum_{7}$ CPAHs) at different sites are listed in Table 1. In general, the  $\sum_{16}$ PAHs in the surface soils varied from 4.69 mg kg<sup>-1</sup> (Rs-3) to 22.67 mg kg<sup>-1</sup> (Ag-1), with an arithmetic mean of 11.72 mg kg<sup>-1</sup>. Meanwhile, the  $\sum_{7}$ CPAHs ranged from 0.72 mg kg<sup>-1</sup> (Rs-3) to 10.06 mg kg<sup>-1</sup> (Sp-1), with an arithmetic mean of 4.35 mg kg<sup>-1</sup>. These measured concentrations greatly exceed the level of natural PA(1) concentrations found in soil (0.001–0.010 mg kg<sup>-1</sup>), which are primarily derived from plant synthesis and natural fires (Edwards 1983). This result indicates that the soils from the area of the present study have been significantly affected by anthropogenic activities.

In coal stockpile soils, the highest  $\sum_{16}$ PAHs was found in Sp-1 (17.23 mg kg<sup>-1</sup>), followed by Sp-3 (15.35 mg kg<sup>-1</sup>) and Sp-2 (12.52 mg kg<sup>-1</sup>). The high level of  $\sum_{16}$ PAHs at Sp-1, which is near the pivot of the coal haul road, was perhaps caused by the combined effect of intensive coal stockpiling activities in the past d the coal hauling traffic. During coal stockpiling process, coal particles can spread to the **a**ll through stockpiling operation, transport activities, and erosion of coal piles by wind and water, thus releasing coal

# Table 1 PAHs concentrations in soil samples

Compound	No. of aromatic rings	Concentrations (mg kg <sup>-1</sup> )								
		Site-1			Site-2			Site-3		
		Sp-1	Ag-1	Rs-1	Sp-2	Ag-2	Rs-2	Sp-3	Ag-3	Rs-3
1 Naphthalene (Naph)	2	1.66	4.22	2.09	1.02	1.11	0.57	0.88	0.89	0.66
Acenaphthylene (Acy)	3	0.03	1.94	1.34	0.12	0.71	0.61	0.19	0.96	0.72
Acenaphthene (Acen)	3	0.01	2.57	2.83	0.02	1.51	0.32	0.06	1.74	1.32
Fluorene (Flu)	3	0.08	0.92	0.56	0.11	0.30	0.37	0.34	0.24	0.18
Phenanthrene (Phen)	3	3.34	1.14	0.96	3.71	0.23	0.22	3.08	0.25	0.18
Anthracene (Anth)	3	0.13	0.11	0.10	0.25	0.20	0.13	0.32	0.23	0.17
Fluoranthene (Flan)	4	0.58	3.11	1.30	0.23	0.69	0.40	1.93	0.71	0.53
Pyrene (Pyr)	4	0.89	1.60	0.80	0.58	0.43	0.40	1.48	0.27	0.20
Benzo[a]anthracene (B[a]A)	4	1.01	2.36	0.26	0.56	0.14	0.44	0.63	0.22	0.16
Chrysene (Chry)	4	1.33	0.85	0.40	0.92	0.21	0.10	0.43	0.13	0.10
Benzo[b]fluoranthene (B[b]F)	5	1.82	1.12	0.74	2.34	0.39	0.19	1.04	0.22	0.16
Benzo[k]fluoranthene (B[k]F)	5	2.81	0.41	0.51	1.85	0.27	0.13	0.45	0.12	0.09
Benzo[a]pyrene (B[a]P)	5	0.76	0.23	0.63	0.54	0.34	0.10	2.31	0.17	0.13
Indeno[1,2,3-cd]pyrene (InP)	5	2.22	0.46	0.95	0.17	0.50	0.49	2.00	0.07	0.03
Dibenzo[a,h]anthracene (DB[ah]A)	6	0.11	0.36	0.75	0.03	0.40	0.26	0.07	0.06	0.04
Benzo[g,h,i]pyrylene (B[ghi]P)	6	0.46	1.28	0.20	0.07	0.10	0.02	0.14	0.02	0.01
$\sum_{16}$ PAHs		17.23	22.67	14.42	12.52	7.55	4.76	15.35	6.29	4.69
$\sum_{7}$ CPAHs		10.06	5.79	4.24	6.41	2.26	1.72	6.93	0.99	0.72
$\sum B[a]P_{eq}$		1.67	1.03	1.63	1.07	0.87	0.49	2.80	0.29	0.22
LMW-PAHs (%)		30.47	23.04	33.75	87.06	53.87	90.51	51.34	35.32	68.86
MMW-PAHs (%)		22.10	10.09	30.99	63.23	19.51	27.94	18.02	21.32	21.12
HMW-PAHs (%)		47.43	22.09	41.69	30.78	26.62	13.86	24.59	18.94	10.02

🖄 Springer

native PAHs to the environment (Stout and Emsbo-Mattingly 2008). On the other hand, the lower 2 oncentration of  $\sum_{16}$ PAHs in soil samples from Sp-2 might be related to adsorption and removal effects by the plants (Nadal et al. 2004; Bakker et al. 2000), especially at the spots of land-revegetated area. In addition, considering that site-3 is a newly operated coal stockpile site, it may be not subjected to long-term contamination, thus causing the level of  $\sum_{16}$ PAHs in Sp-3 to be lower than Sp-1. There are quite a few studies in the literature reporting contamination **1** PAHs in coal stockpile soils, but the  $\sum_{16}$ PAHs concentrations in the present study were significantly higher 4 an that measured in our previous study (11.79 mg kg<sup>-1</sup>) (Mizwar and Trihadiningrum 2015).

The highest  $\sum_{16}$  PAHs concentrations from agricultural and residential soils were found in Ag-1  $(22.67 \text{ mg kg}^{-1})$  and Rs-1  $(14.42 \text{ mg kg}^{-1})$ , respectively; the sites were located very close to the coal stockpile and coal haul road. Meanwhile, sites Ag-3 (6.29 mg kg<sup>-1</sup>) and Rs-3 (4.69 mg kg<sup>-1</sup>), which were located quite far from the coal stockpile and coal haul road, showed a lower level of PAHs. These results indicate that the agricultural and residential soils of the present study have been affected by coal stockpiling activities. Furthermore, these measured  $\sum_{16}$ PAHs concentrations were significantly higher than those measured in the agricultural and residential soils, which were located around Anhui coal mine, China (mean values of 0.15 and 0.44 mg kg<sup>-1</sup> for agricultural and residential soil, respectively) (Wang et al. 2010a) and Tiefa coal mine, China (mean value of 0.49 mg kg<sup>-1</sup> for agricultural soils) (Liu et al. 2012).

The national standards concerning allowable PAHs concentration in soils has not yet been regulated in Indones. Malawska and Wiołkomirski (2001) suggested a Polish soil contamination classification system based on 16 USEPA-PAHs as follows: unpolluted soil (natural content) (<0.2 mg kg<sup>-1</sup>), unpolluted soil (increased content) (0.2–0.6 mg kg<sup>-1</sup>), slightly polluted soil (0.6–1 mg kg<sup>-1</sup>), polluted soil (1–5 mg kg<sup>-1</sup>), heavily polluted soil (5–10 mg kg<sup>-1</sup>), and very heavily polluted soil (>10 mg kg<sup>-1</sup>). According to the criteria, 22 % of the surface soils were polluted including Rs-2 and Rs-3, and 22 % were heavily polluted including Ag-2 and Ag-3. Meanwhile, very heavily polluted accountings for 56 % of total samples were Sp-1, Sp-2, Sp-3, Ag-1, and Rs-1.

Compositional profile of PAHs in soils

The 16 USEPA-PAHs can be divided into three groups according to their molecular weight: low molecular weight PAHs with two and three aromatic rings (LMW-PAHs), medium molecular weight PAHs containing four aromatic rings (MMW-PAHs), and high molecular weight PAHs comprising five and six aromatic rings (HMW-PAHs) (Loick et al. 2009). In the coal stockpile soils, HMW-PAHs (42.20 %) were the dominant compounds, followed by LMW-PAHs (34.63 %) and MMW-PAHs (23.16 %). The high content of HMW-PAHs in the studied samples might be associated with the low-rank coals (Stout and Emsbo-Mattingly 2008; Wang et al. 2010b) produced in South Kalimantan. However, other authors describe that lowrank coals are characterized by a high concentration of LMW PAHs (Achten and Hofmann 2009; Xue et al. 2007). The predominance of HMW-PAHs in coal stockpile soil samples might be also due to the occurrence of self-combustion in coal piles (Emsbo-Mattingly and Stout 2011; Ribeiro et al. 2012). Therefore, the source of PAHs inpoils derived from raw coal has hardly been identified due to the lack of information on native coal-bound PAHs in soils (Wang et al. 2010a) and was disturbed by invasion from pyrolitic sources (Liu et al. 2012).

The levels of LMW-PAHs were dominant and formed 56.78 for  $\sum_{16}$ PAHs in the agricultural zone soils, whereas MMW-PAHs and HMW-PAHs contributed 25.18 and 18.03 % of  $\sum_{16}$ PAHs, respectively. Similarly, the dominant compounds in the residential soils were LMW-PAHs (56.74 %), followed by MMW-PAHs (22.84 %) and HMW-PAHs (20.42 %). The abundance of LMW-PAHs in the two kinds of soils implies that this pollution might be caused by incomplete combustion of fossil fuel and the burning of agricultural waste (Kakareka and Kukharchyk 2003).

# PAHs source and contribution estimates

The identification of primary PAHs sources is important for controlling pollutant emissions, and several methods have been proposed to apportion these sources. PAHs diagnostic ratio is one of the most widely used as a tool for identifying and assessing PAHs sources. This method involves pairs of PAHs with the same molar mass and similar physicochemical properties to distinguish between petrogenic and pyrolytic sources (Wang et al.

2010c; Shi et al. 2015). According to the PAHs isomer ratios compiles by Yunker et al. (2002), the Anth/ (Anth+Phen) ratio <0.1 is taken as an indication of per ogenic origin (crude oil or raw coal), while the ratio 1.1 indicates a pyrolytic source (biomass and coal mbustion, and natural fire). The Flan/(Flan+Pyr) tio of less than 0.4 suggests a petrogenic origin, while the value between 0.4 and 0.5 indicates petroleum (liqgid fossil fuel, vehicle, and crude oil) combustion, and values greater than 0.5 indicate combustion of biomass and cal. The ratio of B[a]A/(B[a]A+Chry)<0.2 implies petrogenic sources; 0.2-0.35 indicates biomass and coal burning; and >0.35 indicates petroleum comstion. In addition, the IP/(IP+B[ghi]P) ratio of less an 0.20 likely indicates petrogenic sources, whereas values between 0.2 and 0.5 imply petroleum combustion, and values greater than 0.5 imply the combustion of coal and biomass.

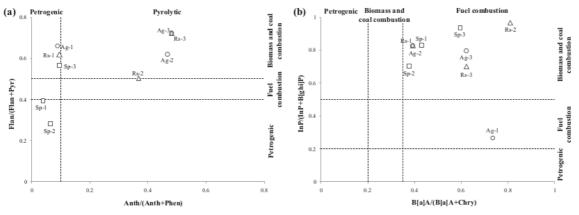
In this study, the values of Anth/(Anth+Phen) were tween 0.04 to 0.48, and the values of Flan / (Flan + Pyr) ranged from 0.28 to 0.72. The cross plot of Anth/(Anth+ Phen) and Flan/(Flan+Pyr) is depicted in Fig. 2a. It indicates that the sources of PAHs in soils could be classified into three distinct groups. About 22 and 33 % of the sampling sites exhibited the typical characteristics of petrogenic origin (Sp-1 and Sp-2) and the mixture of petrogenic, and biomass and coal combustion sources (Sp-3, Ag-1, and Rs-1), respectively. The remaining sites (Ag-2, Ag-3, Rs-2, and Rs-3) showed the signature of a combination of pyrolytic, and biomass and coal combustion sources. On the other hand, the values of B[a]A/ (B[a]A+Chry) and InP/(InP+B[ghi]P) ranged from 0.38 to 0.81 and 0.27 to 0.97, respectively, suggesting a pyrolitic source (Fig. 2b). This indicates that PAHs in

surface soils of coal stockpile and its surrounding area were not from a single source but a mixture of pyrogenic and pyrolytic sources.

Another tool that is usually used to further identify the profiles of PAHs sources is principal components analysis (PCA) followed by multiple linear regression (MLR) (Li et al. 2013; Zuo et al. 2007). PCA/MLR uses PCA to represent the total variability of the original PAHs data in a minimum number of factors. The PCA factor scores for each sample are then used to calculate the contribution percentage of the major sources using MLR (Larsen and Baker 2003). In this study, PCA and MLR analyses were performed using XLSTAT-2014.5.03 in MS Excel 2010 software.

The results of PCA analysis of soil PAHs concentrations are presented in Table 2, with relatively high and moderate factor loadings marked in italics ( $\geq 0.5$ ). Three principal components (PCs) were extracted with varimax rotation, with the accumulative variances accounted for 87.20 % of the total variability. Among the three, factor 1 accounted for 39.42 % of the total variance, is dominated by Naph (0.95), Flu (0.93), Flan (0.93), B[ghi]P (0.90), B[a]A (0.82), Acy (0.78), and Pyr (0.77), with moderate loadings of Acen (0.62) and DB[ah]A (0.51). Naph and Flu considered as components of low temperature pyrolytic sources (Luo et al. 2006). Meanwhile, several authors have reported Acy, Acen, Flan, Pyr, B[a]A, DB[ah]A, and B[ghi]P as predominant biomass and coal combustion profile (Larsen and Baker 2003; Wang et al. 2007; Zuo et al. 2007; Shi et al. 2015). Therefore, factor 1 can represent biomass and coal combustion.

Factor 2 is responsible for 28.90 % of the total variance. This factor is highly weighted by B[k]F





# Environ Monit Assess (2016) 188:152

Table 2	Factor	loadings of	soil	PAHs after	varimax rotation	1
---------	--------	-------------	------	------------	------------------	---

Variable	Principal components (PCs)					
	1	2	3			
Naph	0.95	0.23	-0.19			
Acy	0.78	-0.44	-0.40			
Acen	0.62	-0.49	-0.43			
Flu	0.93	-0.28	-0.07			
Phen	-0.06	0.83	0.50			
Anth	-0.43	-0.07	0.74			
Flan	0.93	-0.09	0.31			
Pyr	0.77	0.30	0.55			
B[a]A	0.82	0.42	0.01			
Chry	0.28	0.96	0.04			
B[b]F	0.06	0.91	0.18			
B[k]F	-0.16	0.97	-0.01			
B[a]P	0.04	0.15	0.96			
InP	0.11	0.47	0.60			
DB[ah]A	0.51	-0.28	-0.30			
B[ghi]P	0.90	0.32	-0.10			
Variance (%)	39.42	28.90	18.88			
Accumulated variance (%)	39.42	68.32	87.20			

Rotation method: Varimax with Kaiser Normalization

Values in italics: relatively high and moderate loadings (≥0.50)

(0.97), Chry (0.96), B[b]F (0.91), and Phen (0.83). Based on the coal types that were dumped in stockpiling sites and a high proportion of Phen, B[b]F and B[k]F in the coal stockpile soils which was associated with unburned low-rank coals (Storn and Emsbo-Mattingly 2008; Wang et al. 2010b), it is reasonable to assign factor 2 as the source from raw coal. Factor 3 accounted for 18.88 % of the total variability, is predominately weighted by B[a]P (0.96) and Anth (0.74), and moderately weighted in InP (0.60), Pyr (0.55), and Phen (0.50). The source this factor represents appears to be road dust collected from the Shanghai urban area (Ren et al. 2006; Liu et al. 2007). In addition, both InP and B[a]P have been identified as typical tracers of vehicular PAH sources (Fang et al. 2007; Larsen and Baker 2003; Shi et al. 2015). Therefore, this factor is selected to represent the vehicular source of PAHs.

MLR was performed on the PCA factor scores to obtain the mass apportionment of the three sources of the total PAHs burden in each soil sample. Factor score 1–3, which represented biomass and coal combustion, raw coal, and vehicular emission sources, were regressed against the standard normalized deviate (Z) of the total PAHs concentration. The MLR equation is as follows:  $Z = \frac{16}{16} 6X_1 + 3.34X_2 + 1.51X_3$  ( $R^2 = 0.976$ ). The quantitative contributions of the three major sources in the surface soil were 48.46 % for factor 1 (biomass and coal combustion), 35.49 % for factor 2 (raw coal), and 16.05 % for factor 3 (vehicular emission).

# Risk assessment of PAHs

Toxicity equivalent quantity of benzo[a]pyrene (TEQ-B[a]P) was used to assess the ecotoxicological risk at a specific site. The total B[a]P equivalent concentration (B[a]P<sub>eq</sub>) was calculated as the sum of multiplying the concentration of individual PAH by the corresponding toxic equivalent factors (TEFs) (12 ang et al. 2013). The TEFs for 7 CPAHs including B[a]A, B[a]P, B[b]F, B[k]F, IP, DB[ah]A, and Chry are 0.1, 1, 0.1, 0.01, 0.1, 1, and 0.001, respectively (Tsai et al. 2004). This method has the main advantage of being relatively easy to apply in the affected human environment. However, underestimation of the risk may occur because only limited PAH compounds are considered (WHO/IPCS 1998).

As listed in Table 1, the values of  $\sum B[a]P_{eq}$  from the different sampling sites vary from 0.22 mg kg<sup>-1</sup> (Rs-3) to 2.80 mg kg<sup>-1</sup> (Sp-3), with an 1 rithmetic mean of 1.22 mg kg<sup>-1</sup>. The coal stockpile soils had the highest mean B[a]Peq, with a value of 1.85 mg kg<sup>-1</sup>, compared with agricultural soil (0.73 mg kg<sup>-1</sup>) and residential soil  $(0.78 \text{ mg kg}^{-1})$ . This is due to the higher concentration of 7 CPAHs in the coal stockpile soils than those in agricultural and residential soils. Moreover, it should be roted that the influence of the high B[a]P concentration was taken into account for the high value of  $\sum B[a]P_{eq}$  in Sp-3. These values suggested that the higher carcinogenic potency in the coal stockpile soils, especially in Sp-fashould be given much more attention. In addition, the local residents could be affected by the carcinogenic potency of the high value of B[a]Peq in residential soils, and a certain quantity of B[a]Peq exposure to agricultural soils could create potential risk through enrichment in the food chain.

#### Conclusion

The total contents of 16 USEPA-PAHs in studied soil samples were higher than those in other studies and the

standards of Poland. The coal stockpiling activities evidently promoted the PAHs contamination level due to the PAHs in the coal stockpile soils being remarkably higher than those the agricultural and residential soils. Coal stockpiling activities not only contaminated the coal stockpile soils but also affected both the agricultural and residential soils surrounding the coal stockpile sites. The PAHs diagnostic ratio results indicated that PAHs in surface soils were a mixture of pyrogenic and pyrolytic sources. The PCA/MLR results showed that biomass and coal combustion, raw coal, and vehicular emission were potentially the main sources for PAHs contamination in the study area. The high value of B[a]P<sub>eq</sub> suggests that the soils of the study area are highly contaminated and pose a potential health risk to humans.

Acknowledgments The work was funded by the Ministry of Research, Technology and Higher Education of the Republic of Indonesia (Research contract No. 056/UN8.2/PL/2015).

#### References

- Achten, C., & Hofmann, T. (2009). Native polycyclic aromatic hydrocarbons (PAH) in coals—a hardly recognized source of environmental contamination. *Science of the Total Environment*, 407(8), 2461–2473. doi:10.1016/j.scitotenv. 2008.12.008.
- Ahrens, M. J., & Morrisey, D. J. (2005). Oceanography and marine biology: an annual review. In R. N. Gibson, R. J. A. Atkinson, & J. D. M. Gordon (Eds.), *Oceanography and marine biology—an annual review*) (pp. 69–122). London: Taylor & Francis.
- Antizar-Ladislao, B., Lopez-Real, J., & Beck, A. J. (2004). Bioremediation of polycyclic aromatic hydrocarbon (PAH)contaminated waste using composting approaches. *Critical Reviews in Environmental Science and Technology*, 34(3), 249–289. doi:10.1080/10643380490434119.
- Bakker, M. I., Casado, B., Koerselman, J. W., Tolls, J., & Kollöffel, C. (2000). Polycyclic aromatic hydrocarbons in soil and plant samples from the vicinity of an oil refinery. *Science of the Total Environment, 263*(1–3), 91–100. doi:10. 1016/S0048-9697(00)00669-0.
- Edwards, N. T. (1983). Polycyclic aromatic hydrocarbons (PAH's) in the terrestrial environment—a review. *Journal of Environmental Quality*, 12(4), 427–441. doi:10.2134/ jeq1983.00472425001200040001x.
- Emsbo-Mattingly, S. D., & Stout, S. A. (2011). Semivolatile hydrocarbon residues of coal and coal tar. In G. B. Stracher, A. Prakash, & E. V. Sokol (Eds.), *Coal and Peat Fires: A Global Perspective, vol 1* (Vol. 1, pp. 173–208): Elsevier.
- ESDM. (2012). Indonesia mineral and coal mining statistics 2012. Jakarta: Dirjen Minerba, Kementerian Energi dan Sumber Daya Mineral.

- Fang, M.-D., Hsieh, P.-C., Ko, F.-C., Baker, J. E., & Lee, C.-L. (2007). Sources and distribution of polycyclic aromatic hydrocarbons in the sediments of Kaoping river and submarine canyon system, Taiwan. *Marine Pollution Bulletin*, 54(8), 1179–1189. doi:10.1016/j.marpolbul.2007.04.012.
- Haritash, A. K., & Kaushik, C. P. (2009). Biodegradation aspects of polycyclic aromatic hydrocarbons (PAHs): a review. *Journal of Hazardous Materials*, 169(1-3), 1–15. doi:10. 1016/j.jhazmat.2009.03.137.
- Kakareka, S. V., & Kukharchyk, T. I. (2003). PAH emission from the open burning of agricultural debris. *Science of the Total Environment*, 308(1–3), 257–261. doi:10.1016/S0048-9697(02)00650-2.
- Larsen, R. K., & Baker, J. E. (2003). Source apportionment of polycyclic aromatic hydrocarbons in the urban atmosphere: a comparison of three methods. *Environmental Science & Technology*, 37(9), 1873–1881. doi:10.1021/es0206184.
- Lee, B.-K., & Vu, V. T. (2010). Sources, distribution and toxicity of polyaromatic hydrocarbons (PAHs) in particulate matter. In V. Villanyi (Ed.), *Air pollution* (pp. 99–122). Rijeka, Croatia: InTech.
- Li, X., Zhao, T., Zhang, C., Li, P., Li, S., & Zhao, L. (2013). Source apportionment of polycyclic aromatic hydrocarbons in agricultural soils of Yanqing County in Beijing, China. *Environmental Forensics*, 14(4), 324–330. doi:10.1080/ 15275922.2013.843613.
- Liu, M., Cheng, S. B., Ou, D. N., Hou, L. J., Gao, L., Wang, L. L., et al. (2007). Characterization, identification of road dust PAHs in central Shanghai areas, China. *Atmospheric Environment*, 41(38), 8785–8795. doi:10.1016/j.atmosenv. 2007.07.059.
- Liu, J., Liu, G., Zhang, J., Yin, H., & Wang, R. (2012). Occurrence and risk assessment of polycyclic aromatic hydrocarbons in soil from the Tiefa coal mine district, Liaoning, China. *Journal of Environmental Monitoring*, 14(10), 2634–2642. doi:10.1039/c2em30433c.
- Loick, N., Hobbs, P. J., Hale, M. D. C., & Jones, D. L. (2009). Bioremediation of poly aromatic hydrocarbon (PAH)-contaminated soil by composting. *Critical Reviews in Environmental Science and Technology*, 39(4), 271–332. doi:10.1080/10643380701413682.
- Luo, X.-J., Chen, S.-J., Mai, B.-X., Yang, Q.-S., Sheng, G.-Y., & Fu, J.-M. (2006). Polycyclic aromatic hydrocarbons in suspended particulate matter and sediments from the Pearl River Estuary and adjacent coastal areas, China. *Environmental Pollution*, 139(1), 9–20. doi:10.1016/j. envpol.2005.05.001.
- Malawska, M., & Wiołkomirski, B. (2001). An analysis of soil and plant (Taraxacum officinale) contamination with heavy metals and polycyclic aromatic hydrocarbons (PAHs) in the area of the railway junction Hawa Główna, Poland. *Water*, *Air, and Soil Pollution, 127*(1–4), 339–349. doi:10.1023/ A:1005236016074.
- Mizwar, A., & Trihadiningrum, Y. (2015). PAH contamination in soils adjacent to a coal-transporting facility in Tapin District, South Kalimantan, Indonesia. Archives of Environmental Contamination and Toxicology, 69(1), 62–68. doi:10.1007/ s00244-015-0141-z.
- Nadal, M., Schuhmacher, M., & Domingo, J. L. (2004). Levels of PAHs in soil and vegetation samples from Tarragona County,

D Springer


Page 9 of 9 152

Spain. Environmental Pollution, 132(1), 1–11. doi:10.1016/j. envpol.2004.04.003.

- Nas, C., & Hidartan (2010). Quality of Kalimantan coking coals, Indonesia. Paper presented at the 37th Symposium of the Geology of the Sydney Basin, University of New South Wales, Australia, May 6–7, 2010
- Pies, C., Yang, Y., & Hofmann, T. (2007). Distribution of polycyclic aromatic hydrocarbons (PAHs) in floodplain soils of the Mosel and Saar river. *Journal of Soils and Sediments*, 7(4), 216–222. doi:10.1065/jss2007.06.233.
- Ray, S., Khillare, P. S., Agarwal, T., & Shridhar, V. (2008). Assessment of PAHs in soil around the International Airport in Delhi, India. *Journal of Hazardous Materials*, 156(1-3), 9–16. doi:10.1016/j.jhazmat.2007.11.099.
- Ren, Y., Zhang, Q., & Chen, J. (2006). Distribution and source of polycyclic aromatic hydrocarbons (PAHs) on dust collected in Shanghai, People's Republic of China. *Bulletin of Environmental Contamination and Toxicology*, 76(3), 442– 449. doi:10.1007/s00128-006-0941-y.
- Ribeiro, J., Silva, T., Mendonca Filho, J. G., & Flores, D. (2012). Polycyclic aromatic hydrocarbons (PAHs) in burning and non-burning coal waste piles. *Journal of Hazardous Materials*, 199–200, 105–110. doi:10.1016/j.jhazmat.2011. 10.076.
- Riswandi, H. (2008). Pengaruh Lingkungan Pengendapan Terhadap Kualitas Batubara Daerah Tapin Kalimantan Selatan. Jurnal Ilmiah MTG, 2(1), 24–31.
- Shi, B., Wu, Q., Ouyang, H., Liu, X., Zhang, J., & Zuo, W. (2015). Distribution and source apportionment of polycyclic aromatic hydrocarbons in the surface soil of Baise, China. *Environmental Monitoring and Assessment, 187*(5), 232. doi:10.1007/s10661-015-4465-y.
- Short, J. W., Irvine, G. V., Mann, D. H., Maselko, J. M., Pella, J. J., Lindeberg, M. R., et al. (2007). Slightly weathered Exxon Valdez oil persists in Gulf of Alaska beach sediments after 16 years. *Environmental Science & Technology*, 41(4), 1245– 1250.
- Stout, S. A., & Emsbo-Mattingly, S. D. (2008). Concentration and character of PAHs and other hydrocarbons in coals of varying rank—implications for environmental studies of soils and sediments containing particulate coal. Organic Geochemistry, 39(7), 801–819. doi:10.1016/j.orggeochem. 2008.04.017.
- Sun, Y. Z., Fan, J. S., Qin, P., & Niu, H. Y. (2009). Pollution extents of organic substances from a coal gangue dump of Jiulong Coal Mine, China. *Environmental Geochemistry and Health*, 31(1), 81–89. doi:10.1007/s10653-008-9158-9.
- Tsai, P.-J., Shih, T.-S., Chen, H.-L., Lee, W.-J., Lai, C.-H., & Liou, S.-H. (2004). Assessing and predicting the exposures of polycyclic aromatic hydrocarbons (PAHs) and their carcinogenic potencies from vehicle engine exhausts to highway toll

station workers. *Atmospheric Environment, 38*(2), 333–343. doi:10.1016/j.atmosenv.2003.08.038.

- USA-EPA (2015). Appendix A to 40 CFR, Part 423. (Washington, DC:USA-EPA, September 2015). Available at http://www. epa.gov/sites/production/files/2015-09/documents/prioritypollutant-list-epa.pdf
- Wang, R., & Liu, G. (2015). Variations of concentration and composition of polycyclic aromatic hydrocarbons in coals in response to dike intrusion in the Huainan coalfield in eastern China. Organic Geochemistry, 83–84, 202–214. doi:10.1016/j.orggeochem.2015.03.014.
- Wang, Z., Li, K., Lambert, P., & Yang, C. (2007). Identification, characterization and quantitation of pyrogenic polycylic aromatic hydrocarbons and other organic compounds in tire fire products. *Journal of Chromatography A*, 1139(1), 14–26. doi:10.1016/j.chroma.2006.10.085.
- Wang, R., Liu, G., Chou, C.-L., Liu, J., & Zhang, J. (2010a). Environmental assessment of PAHs in soils around the Anhui Coal District, China. Archives of Environmental Contamination and Toxicology, 59(1), 62–70. doi:10.1007/ s00244-009-9440-6.
- Wang, R., Liu, G., Zhang, J., Chou, C.-L., & Liu, J. (2010b). Abundances of polycyclic aromatic hydrocarbons (PAHs) in 14 Chinese and American coals and their relation to coal rank and weathering. *Energy & Fuels*, 24(11), 6061–6066. doi:10. 1021/ef1010622.
- Wang, W., Massey Simonich, S. L., Xue, M., Zhao, J., Zhang, N., Wang, R., et al. (2010c). Concentrations, sources and spatial distribution of polycyclic aromatic hydrocarbons in soils from Beijing, Tianjin and surrounding areas, North China. *Environmental Pollution*, 158(5), 1245–1251. doi:10.1016/j. envpol.2010.01.021.
- Wang, R., Jiamei, Z., Jingjing, L., & Liu, G. (2013). Levels and patterns of polycyclic aromatic hydrocarbons in coal-fired power plant bottom ash and fly ash from Huainan, China. *Archives of Environmental Contamination and Toxicology*, 65(2), 193–202. doi:10.1007/s00244-013-9902-8.
- WHO/IPCS. (1998). Environmental Health Criteria 202. Selected non heterocyclic PAHs. Geneva: WHO.
- Xue, J., Liu, N., Chou, C.-L., Zheng, Q., et al. (2007). Factors that influence the extraction of polycyclic aromatic hydrocarbons from coal. *Energy & Fuels*, 21(2), 881–890. doi:10.1021/ ef0605753.
- Yunker, M. B., Macdonald, R. W., Vingarzan, R., Mitchell, R. H., Goyette, D., & Sylvestre, S. (2002). PAHs in the Fraser River basin: a critical appraisal of PAH ratios as indicators of PAH source and composition. *Organic Geochemistry*, 33(4), 489– 515. doi:10.1016/S0146-6380(02)00002-5.
- Zuo, Q., Duan, Y. H., Yang, Y., Wang, X. J., & Tao, S. (2007). Source apportionment of polycyclic aromatic hydrocarbons in surface soil in Tianjin, China. *Environmental Pollution*, 147(2), 303–310. doi:10.1016/j.envpol.2006.05.029.



# Assessment of polycyclic aromatic hydrocarbons (PAHs) contamination in surface soil of coal stockpile sites in South Kalimantan, Indonesia

ORIGINA	ALITY REPORT				
SIMILA	6% ARITY INDEX	12% INTERNET SOURCES	12% PUBLICATIONS	<mark>%</mark> student pa	PERS
PRIMAR	Y SOURCES				
1	(6-28-14 http://2 Internet Sou	10.72.146.199/b	oitstream/361	006/2593/1	7% /c2er
2	PAHs ir China",	Wang. "Environn Soils Around th Archives of Env hination and Tox	ne Anhui Coal ironmental	District,	4%
3	Junjun 2 Yanguo aromat enviror distribu and Eco	eng Zhai, Zhihu Zhang, Rui Zuo, Teng, Jinsheng ic hydrocarbons ment of Beijing, ition, trends and blogical Risk Ass tional Journal, 2	Jin Wu, Jie Ya Wang. "Polyc (PAHs) in the China: Level Sources", Hu essment: An	ng, cyclic e s,	3%
4	www.ta	ndfonline.com			2%



Exclude quotes On

Exclude bibliography On

Exclude matches < 2%