
MANAJEMEN

ISSN 2087-0469





Current Archives Announcements About -

Home / Editorial Team

Editorial Team

Editor in Chief

Efi Yuliati Yovi, (Scopus ID: <u>56021619600</u>), Department of Forest Management, Faculty of Forestry, IPB University, Indonesia

Associate Editor

Hendrayanto, (Scopus ID: <u>7409620536</u>), Department of Forest Management, Faculty of Forestry, IPB University, Indonesia

Section Editor

Yasushi Suzuki, (Scopus ID: 56143195300), Faculty of Agriculture and Marine Science, Kochi University, Japan

Siegfried Lewark, (Scopus ID: <u>6506303582</u>), Institute of Forest Sciences, University of Freiburg, Germany

Production Editor

Q Search

About JMHT

Ediorial Team

Focus and Scope

Ethics in Publishing

Peer-Review Process

Contact

Indexed by:



Priyanto, Department of Forest Management, Faculty of Forestry, IPB University, Indonesia

Board of Editor

Bramasto Nugroho, (Scopus ID: 57132690700), Department of Forest Management, Faculty of Forestry, IPB University, Indonesia

Cecep Kusmana, (Scopus ID: <u>30467860100</u>), Department of Silviculture, Faculty of Forestry, IPB University, Indonesia

Dalia Abbas, (Scopus ID: <u>34867754500</u>), Department of Environmental Science, American University, United States

Dodik Ridho Nurrochmat, (Scopus ID: <u>56403310100</u>), Department of Forest Management, Faculty of Forestry, IPB University, Indonesia

Dudung Darusman, (Scopus ID: <u>56491079000</u>), Department of Forest Management, Faculty of Forestry, IPB University, Indonesia

Elias, Department of Forest Management, Faculty of Forestry, IPB University, Indonesia

Enrico Marchii, (Scopus ID: <u>35186159400</u>), Dipartimento di Gestione dei Sistemi Agrari, Alimentari e Forestali (GESAAF), University of Florency, Italy

Endang Suhendang, (Scopus ID: <u>56803786700</u>), Department of Forest Management, Faculty of Forestry, IPB University, Indonesia

Hardjanto, (Scopus ID: 57195371786), Department of Forest Management, Faculty of Forestry, IPB University, Indonesia

I Nengah Surati Jaya, (Scopus ID: <u>57188535831</u>), Department of Forest Management, Faculty of Forestry, IPB University, Indonesia

Siegfried Lewark, (Scopus ID: <u>6506303582</u>), Institute of Forest Sciences, University of Freiburg, Germany

Yasushi Suzuki, (Scopus ID: <u>56143195300</u>), Faculty of Agriculture and Marine Science, Kochi University, Japan



Clarivate Emerging Sources Analytics **Citation Index**











Submission preparation by author(s):

Ethics and Anti Plagiarism Statement

Author Agreement Declaration

Article Template

Grammarly checking

Woodam Chung, (Scopus ID: 18036654500), Oregon State University, United States

Yozo Yamada, (Scopus ID: <u>55471448800</u>), Faculty of Agriculture, Ehime University, Japan

Zhang Yujun, (Scopus ID: <u>56178875900</u>), Beijing Forestry University, China, China

Copy Editor

Yulius Hero, Department of Forest Management, Faculty of Forestry, IPB University, Indonesia

Pipiet Larasatie, (Scopus ID: <u>57204967863</u>), College of Forestry, Oregon State University, USA

In collaboration with:



Information

For Readers

For Authors

For Librarians

Current Issue





RSS 1.0

ISSN: 2087-0469

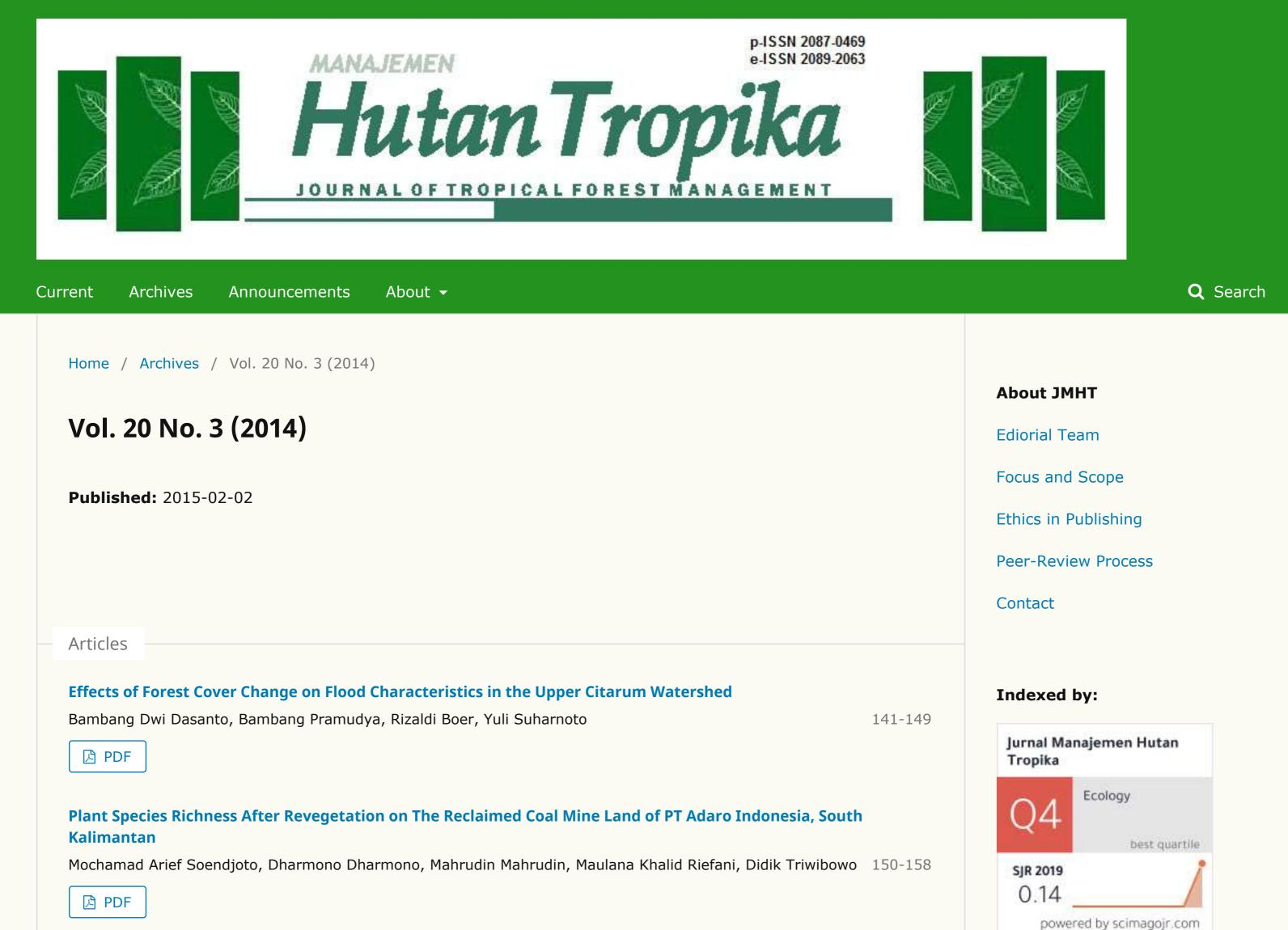
E-ISSN: 2089-2063



This journal is published under the terms of the Creative Commons Attribution 4.0 International License

00211855 visitors since November 2016





The State and the Development of Industrial Plantation Forest		
Sudarmalik Sudarmalik, Hariadi Kartodihardjo, Sudarsono Soedomo, Soeryo Adiwibowo	159-166	Scopus Scopus®
A Comparative Study on The Perception of Forest Landscape Using LIST Method Between University S Japan and Indonesia	tudents of	Clarivate Emerging Sources Analytics Citation Index
Prita Indah Pratiwi, Bambang Sulistyantara, Andi Gunawan, Katsunori Furuya PDF	167-178	DOAJ DIRECTORY OF OPEN ACCES
Reforming the Gazettment of State Forest Area in Riau Province Pernando Sinabutar, Bramasto Nugroho, Hariadi Kartodihardjo, Dudung Darusman	179-186	CABI EBSCO
Customary Right Compensation and Forest Villages Development Programs of Mangrove Company at Papua Barat Wahyudi Wahyudi, Max Jondudago Tokede, Zulfikar Mardiyadi, Ana Tampang, Mahmud Mahmud	: Bintuni Bay 187-194	Google
Evaluation of Annual Allowable Cut (AAC) Determination of Teak Forest Plantations in Perum Perhuta Rohman Rohman, Sofyan P Warsito, Nunuk Supriyatno, Ris Hadi Purwanto, Catur Atmaji PDF	ni, Indonesia 195-201	Exercise and Francisco Index
		Submission preparation by author(s): Ethics and Anti Plagiarism Statement

Grammarly checking

In collaboration with:



Information

For Readers

For Authors

For Librarians

Current Issue





RSS 1.0

ISSN : 2087-0469

E-ISSN: 2089-2063



This journal is published under the terms of the <u>Creative Commons Attribution 4.0 International License</u>

00211854 visitors since November 2016



Plant Species Richness After Revegetation on The Reclaimed Coal Mine Land of PT Adaro Indonesia, South Kalimantan

Mochamad Arief Soendjoto^{1*}, Dharmono², Mahrudin², Maulana Khalid Riefani², Didik Triwibowo³

¹Faculty of Forestry, Lambung Mangkurat University, Jalan Ahmad Yani Km 36, Banjarbaru, Indonesia 70714 ²Faculty of Teaching and Educational Science, Lambung Mangkurat University, Jalan Hasan Basry, Banjarmasin, Indonesia

70123

³PT Adaro Indonesia, Hauling Road Km 73 Wara, Tanjung, Indonesia

Received June 4, 2014/Accepted November 21, 2014

Abstract

The focus of monitoring was the plant purposely cultivated because after re-vegetation, there were a very few of other plants growing naturally on reclimed coal mining area which were recorded, whereas these plants had important values. The research aimed to record all plants and to identify predominant plants over the reclaimed land of PT Adaro Indonesia. There were four sampling locations with 13 squares of $50 \times 20 \text{ m}^2$ on each location established and on each square there were 5 plots of $2 \times 2 \text{ m}^2$ plotse made. Both plant species and its individual number of woodyplant saplings were recorded on each square, so in each plot, there were small species and its individual number of either woody-plant seedlings or non-woody plants (herbs/shrubs, grasses, ferns). The relative density and the relative frequency of woody or non-woody plants were summed to obtain the important value index (IVI) of each successional stage. There were 107 plant species consisting of 32, 43, 27, and 5 species of saplings, seedlings/herbs/shrubs, grasses, and ferns respectively. From those species, 16 species of woody plants and 2 species of herbs were planted purposely, other species grew naturally and even some of them were dominants. Either the number of plants or the dominating plant is varied according to the sampling location and the growing stage.

Keywords: plant, revegetation, richness, sapling, seedling

*Correspondence author, email: masoendjoto@gmail.com, tel.: +62-511-4772290

Introduction

Almost all coal minings in Indonesia use open mining system. The system converts the landforms and influences the biotic components (plants, animals), the abiotic components (physical, chemical), and the community (social, economics, culture). According to Subowo (2011), open coal-mining should be conducted carefully, due to the conversion of the landform, the damage of soil structure, the lack of top soil, the change of top soil ecosystem equilibrium, the decrease of land productivity, and the reduce of the environmental quality.

Based on *Perjanjian Karya Pengusahaan Pertambangan Batubara (PKP2B)* with Indonesian Government, PT Adaro Indonesia, the coal-mining company operating in Balangan Regency and Tabalong Regency, South Kalimantan Province, commits to reduce the negative impact of coal mining as maximum as possible. Basically the commitment is an obligatory and has to be realized by all coal-mining companies. After mining coal, the company has to reclaim the ex-coal-mining area and then conducts re-vegetation on this area. The plants for re-vegetation have to fulfil the conditions of government's regulations. The development of vegetation is monitored periodically suitable with the guidances mentioned in the environmental documents. Monitoring results are reported to the related institution (Ministry of Environment, Ministry of Forestry). The main focus of environment monitoring by the coal companies in Indonesia is the plants planted purposely. Not many plants growing naturally after re-vegetation are recorded. In fact, such plants are not less important than the plants for re-vegetation. The research was conducted not only to entirely record all plants growing after re-vegetation on the reclaimed coal mininge land, but also to identify the predominant ones based on the successional stage.

Data on plants after re-vegetation is necessary. They can be used as an initial standard relation with what the company will do or what it has to do later. In the other words, it is necessary to develop a standardation to evaluate the success of re-vegetation and to soundly plan the next treatments (planting, replanting, enriching, maintaining) on the reclaimed land.

Methods

Data were collected in December 2013 on the reclaimed ex-coal-mining area of PT Adaro Indonesia. There were four sampling locations representing the area. The coordinate of the sampling locations and the date of planting were presented in Table 1, but the positions were shown in Figure 1.

On each location, 13 squares of 50×20 m² were established systematically, and on each square, 5 plots of 2×2 m² were made. One plot was positioned on the center of the

Loc. no.	Sampling location	A	Coordinate		Date of planting (re-	Age till December 2013	
		Area (ha)	Е	N	vegetation)	Year	Month
1	Disposal C 6-7	1.39	338619	9760701	September 2012	1	3
2	Disposal Wara	1.36	330507	9758599	May 2012	1	7
3	Disposal S-7	3.21	330914	9753890	February 2012	1	10
4	Disposal IPBF	2.27	330932	9752964	February 2012	1	10

Table 1 Coordinate of sampling locations and date of planting




Figure 1 Four sampling locations.

square and the others were on each corner of the square.

Data recorded on each square were about both the plant species and the number of sapling species, but on each plot, the data were about the plant species and the number of seedling species for woody plants and herb/bush, grass, or fern for non-woody plants. The initial survey showed that no woody plant was pole (diameter 10 - < 20 cm) or even tree (diameter ≥ 20 cm). The existing woody plants were seedlings (height < 1.5 m) or saplings (height ≥ 1.5 m with diameter < 10 cm).

Data were analyzed to obtain important value index (IVI) for each growing stage. IVI of seedling is the sum of RD (relative density) and RF (relative frequency). The similar way is for both IVI of sapling and IVI of non-woody plant. The formulas are as shown in Equation [1], Equation [2], Equation [3], and Equation [4],

$D_{\rm c} = \frac{\text{Individual number of species - i}}{\times 100\%}$	<i>Г</i> 17
$D_i = \frac{1}{1000}$ The area of sampling plots or square	[1]

Table 2 Plant species and its IVI in each sampling location

$$RD = \frac{\text{Density of species} - i}{\text{Density of all species}} \times 100\%$$
 [2]

$$F_i = \frac{\text{The number of plots of squares species - i found}}{\text{The number of plots or squares}}$$
[3]

$$R = \frac{\text{The number of plots of square species - i found}}{\text{The number of plots or squares}}$$
[4]

Results and Discussion

There were 107 plant species found in four sampling locations namely 32 woody sapling species, 43 species of seedlings/herbs/shrubs, 27 species of grasses, and 5 species of ferns (Table 2). From this number, there were 16 woody plant species and 2 species of herbs which were proposely planted. The others were the wild plant species which grew naturally.

No.	Family	Scientific name	Indonesian name	Loc-1	Loc-2	Loc-3	Loc-4
Α	Woody plants						
1	Caesalpinaceae	Cassia siamea	Johar	45.53	26.12	12.20	22.07
2	Caesalpinaceae	Sesbania grandiflora	Turi	39.52	0.94	57.37	3.75
3	Euphorbiaceae	Hevea brasiliensis	Karet	0.00	3.85	0.00	0.00
4	Lamiaceae	Gmelina arborea	Gmelina	7.06	34.26	0.00	0.00
5	Malvaceae	Ceiba pentandra	Randu	0.00	0.94	1.48	0.00
6	Mimosaceae	Acacia auriculiformis	Akasia daun kecil	0.00	0.00	9.06	15.78
7	Mimosaceae	Acacia mangium	Akasia daun lebar	0.00	10.97	13.05	11.05
8	Mimosaceae	Calliandra callothyrsus	Kaliandra	10.22	3.45	15.07	4.04
9	Mimosaceae	Leucaena glauca	Lamtoro	23.03	12.67	47.06	43.30
10	Mimosaceae	Paraserianthes falcataria	Sengon	37.91	37.33	9.60	7.65
11	Mimosaceae	Samanea saman	Trembesi	0.00	0.00	9.19	0.00
12	Myrtaceae	Eucalyptus alba	Alba	0.00	0.00	3.95	0.00
13	Myrtaceae	Eucalyptus sp.	-	0.00	9.49	9.68	0.00
14	Myrtaceae	Melaleuca cajuputi	Galam	0.00	8.77	0.00	0.00
15	Papilionaceae	Gliricidia sepium	Gamal	6.27	0.00	0.00	0.00
16	Rubiaceae	Anthocephalus cadamba	Jabon	0.00	12.77	0.00	0.00
17	Euphorbiaceae	Endospermum malaccense	Merbulan, kayu labu,	0.00	0.00	0.00	1.21
18	Euphorbiaceae	Homalanthus populneus	Kareumbi	0.00	14.51	0.00	0.57
19	Euphorbiaceae	Macaranga gigantea	Mahang	0.00	3.75	0.00	0.00
20	Euphorbiaceae	Macaranga heynei	-	0.00	0.00	0.00	4.47
21	Euphorbiaceae	Macaranga trichocarpa	-	9.34	0.00	0.00	12.64
22	Euphorbiaceae	Macaranga triloba	Mahang damar	0.00	2.24	0.00	2.83
23	Euphorbiaceae	Mallotus paniculatus	Balik angin	0.00	0.00	0.00	2.98
24	Lamiaceae	Vitex pubescens	Halaban	0.00	2.91	0.00	32.54
25	Malvaceae	Commersonia bartramia	Blencong	2.54	8.30	0.00	2.84
26	Moraceae	Ficus grossularioides	Ara perak	0.00	0.00	0.00	3.12
27	Moraceae	Ficus uncinata	Entimo, maning	15.58	1.12	4.62	0.00
28	Myrtaceae	Syzygium polyanthum	Salam	0.00	0.00	0.00	2.63
29	Rubiaceae	Pavetta wallichiana	-	0.00	0.00	0.00	2.34
30	Rutaceae	Melicope sp.	-	0.00	0.00	0.00	6.67
31	Ulmaceae	Trema cannabina	-	2.98	0.00	7.66	0.00
32	Ulmaceae	Trema orientalis	Angrung, mengkirai	0.00	5.60	0.00	17.54
В	Soodlings/howhs/shouhs	IVI total for woody plants		200.00	200.00	200.00	200.00
р 1	Seedlings/herbs/shrubs Caesalpinaceae	Centrosema pubescens	Kekacangan, kibesin	31.50	9.29	37.70	4.15
2	Papilionaceae	Pueraria phaseoloides	Kacang ruji, krandang	3.99	75.72	20.86	3.64
3	Acanthaceae	Asystasia intrusa	Gandarusa	5.99	-	2.21	-
4	Amaranthaceae	Amaranthus spinosus L	Bayam duri	-	_	1.69	-
5	Asteraceae	Ageratum conyzoides	Bandotan	10.27	-	-	7.82
6	Asteraceae	Crassocephalum crepidioides	Sintrong, jambrong	3.61	_	_	2.53
7	Asteraceae	Eupatorium odoratum L	Kirinyuh	0.37	-	17.92	10.29
'	1.5.01 40040	Sapator tain outor atain E	i sining un	0.01		11.74	10.27

Table 2 Continued

No.	Family	Scientific name	Indonesian name	Loc-1	Loc-2	Loc-3	Loc-4
8	Asteraceae	Mikania micrantha	Mikania	-	14.26	-	0.84
9	Asteraceae	Porophyllum ruderale	Ketumbar bolivia	7.97	-	14.86	9.31
10	Asteraceae	Vernonia cinerea	Sapapulut, sawi langit	0.31	-	2.16	3.31
11	Asteraceae	Wedelia trilobata	Seruni rambat	19.22	-	1.69	-
12	Butomaceae	Limnocharis flava	Genjer	7.41	-	-	-
13	Caesalpinaceae	Cassia alata	Gulinggang	0.93	-	_	-
14	Caryophyllaceae	Drymaria villosa	Cemplongan	0.99	-	_	_
		-				10.00	10 (
15	Convolvulaceae	Merremia peltata	Bidaraan, mantangan	28.20	2.96	15.75	13.60
16	Cycadaceae	Cycas sp.	-	-	-	-	0.22
17	Hemerocallidaceae	Dianella ensifolia	Jambaka, menuntil	-	3.23	1.11	-
18	Hypoxidaceae	Molineria capitulata	Bedur, congkok	3.29	-	-	20.3
19	Lamiaceae	Hyptis capitata	Kenop	1.87	-	-	0.29
20	Malvaceae	Hibiscus radiatus	Mrambos merah	2.42	-	2.69	-
21	Malvaceae	Melochia corchorifolia	_	-	0.67	-	1.16
22	Malvaceae	Sida rhombifolia	- Sidaguri, otok-otok	-	-	3.85	-
		÷					9.53
23	Malvaceae	Urena sinuata	Pulutan	-	-	-	
24	Melastomataceae	Melastoma affine	Karamunting (kecil)	-	4.18	-	29.0
25	Melastomataceae	Melastoma malabathricum	Karamunting (besar)	2.24	5.12	-	22.9
26	Menispermaceae	Cyclea laxiflora		5.10	0.94	1.23	10.93
27	Mimosaceae	Mimosa pigra	Pamayahan	_	11.04	2.27	_
28	Mimosaceae	Mimosa pigra Mimosa pudica	Panayanan Putri malu	5.10	-	15.15	-
29	Myrtaceae	Rhodomyrtus tomentosa	Jejambuan	-	4.44	3.79	9.46
30	Papilionaceae	Cajanus cajan	Kacang gude	-	-	-	0.22
31	Papilionaceae	Crotalaria micans	Orok-orok (runcing)	36.63	56.42	38.22	14.0
32	Papilionaceae	Crotalaria pallida	Orok-orok (bundar)	0.93	3.23	7.39	-
33	Papilionaceae	Crotalaria retusa	Orok-orok (runcing)	4.36	-	1.11	-
34	Papilionaceae	Desmodium heterocarpon	Buntut meyong sisir	-	1.48	-	1.35
		*					
35	Papilionaceae	Flemingia macrophylla	Pok kepokan	2.50	-	-	-
86	Passifloraceae	Passiflora foetida	Permot	8.09	-	5.13	4.55
37	Phyllanthaceae	Phyllantus reticulatus	Mangsi	-	6.07	-	0.95
38	Phyllanthaceae	Sauropus sp.	Kekatukan	0.62	-	-	14.8
39	Polygalaceae	Polygala paniculata	Sasapuan, jukut rindik	3.11	-	-	-
40	Rubiaceae	Borreria alata	Rumput setawar	6.22	-	-	2.73
41	Rubiaceae	Mitracarpus hirtus	-	0.37	-	-	-
42	Verbenaceae	Stachytarpheta indica	Pecut kuda	2.36	-	3.21	-
					0.04	0.21	0.00
43	Zingiberaceae	Alpinia malacensis	Lengkuas hutan	-	0.94	-	0.22
		IVI total for seedllings/herbs/shrubs		200.00	200.00	200.00	200.0
С	Grasses						
1	Cyperaceae	Cyperus difformis	-	26.24	-	0.46	-
2	Cyperaceae	Cyperus eragrostis	_	16.84	10.04	7.47	15.2
3	Cyperaceae	Cyperus flavescens		8.93	0.76	5.62	- 15.2
		51 5	-				-
4	Cyperaceae	Cyperus iria	-	12.26	9.65	26.45	-
5	Cyperaceae	Cyperus rotundus	Teki ladang	20.28	16.49	0.92	-
6	Cyperaceae	Eleocharis dulcis	Purun tikus	-	7.89	19.63	64.2
7	Cyperaceae	Fimbristylis dichotoma	Jukut mata-munding	-	4.64	2.30	-
	11		-				
8	Cyperaceae	Fimbristylis littoralis	Tumbaran	12.81	15.88	10.97	-
9	Cyperaceae	Fuirena ciliaris	Rumput halia	9.04	5.49	26.17	2.6
10	Cyperaceae	Rhynchospora corymbosa	Rumput sendayan	-	-	6.54	-
11	Cyperaceae	Rhynchospora rubra	-	1.02	-	-	4.3
						-	
	Cyperaceae	Scleria bancana	-	19.61	1.29	13.36	14.7
		Andropogon aciculatus	Rumput jarum	-	16.16	2.03	-
	Poaceae	10			10.77	5.35	-
13			Rumput karnet	9.39	19.66		
13 14	Poaceae	Axonopus compressus	Rumput karpet Rumput janggalan	9.39 10.54	19.66 6.67		13.6
13 14 15	Poaceae Poaceae	Axonopus compressus Brachiaria mutica	Rumput janggalan	10.54	6.67	-	
13 14 15 16	Poaceae Poaceae Poaceae	Axonopus compressus Brachiaria mutica Digitaria eriantha	Rumput janggalan Rumput pangola			-	17.9
13 14 15 16	Poaceae Poaceae	Axonopus compressus Brachiaria mutica	Rumput janggalan	10.54	6.67	-	
13 14 15 16 17	Poaceae Poaceae Poaceae Poaceae	Axonopus compressus Brachiaria mutica Digitaria eriantha Cynodon dactylon	Rumput janggalan Rumput pangola Rumput grinting	10.54 - -	6.67 19.90 -	- - 16.49	17.9 -
13 14 15 16 17 18	Poaceae Poaceae Poaceae Poaceae Poaceae	Axonopus compressus Brachiaria mutica Digitaria eriantha Cynodon dactylon Imperata brevifolia	Rumput janggalan Rumput pangola Rumput grinting Ilalang bunga kuning	10.54 - - -	6.67 19.90 - 4.96	- - 16.49 -	17.9 - 13.1
13 14 15 16 17 18 19	Poaceae Poaceae Poaceae Poaceae Poaceae Poaceae	Axonopus compressus Brachiaria mutica Digitaria eriantha Cynodon dactylon Imperata brevifolia Imperata cylindrica	Rumput janggalan Rumput pangola Rumput grinting	10.54 - 1.33	6.67 19.90 - 4.96 7.82	- 16.49 -	17.9 - 13.1 35.1
13 14 15 16 17 18 19	Poaceae Poaceae Poaceae Poaceae Poaceae	Axonopus compressus Brachiaria mutica Digitaria eriantha Cynodon dactylon Imperata brevifolia Imperata cylindrica Panicum dichotomiflorum	Rumput janggalan Rumput pangola Rumput grinting Ilalang bunga kuning Ilalang	10.54 - 1.33 1.20	6.67 19.90 - 4.96	- 16.49 - - 11.71	17.9 - 13.1
13 14 15 16 17 18 19 20	Poaceae Poaceae Poaceae Poaceae Poaceae Poaceae	Axonopus compressus Brachiaria mutica Digitaria eriantha Cynodon dactylon Imperata brevifolia Imperata cylindrica	Rumput janggalan Rumput pangola Rumput grinting Ilalang bunga kuning	10.54 - 1.33	6.67 19.90 - 4.96 7.82	- 16.49 -	17.9 - 13.1 35.1
13 14 15 16 17 18 19 20 21	Poaceae Poaceae Poaceae Poaceae Poaceae Poaceae Poaceae Poaceae	Axonopus compressus Brachiaria mutica Digitaria eriantha Cynodon dactylon Imperata brevifolia Imperata cylindrica Panicum dichotomiflorum Panicum repens	Rumput janggalan Rumput pangola Rumput grinting Ilalang bunga kuning Ilalang - Lempuyangan	10.54 - 1.33 1.20 5.97	6.67 19.90 - 4.96 7.82 7.92	- 16.49 - - 11.71	17.9 - 13.1 35.1
 13 14 15 16 17 18 19 20 21 22 	Poaceae Poaceae Poaceae Poaceae Poaceae Poaceae Poaceae Poaceae Poaceae	Axonopus compressus Brachiaria mutica Digitaria eriantha Cynodon dactylon Imperata brevifolia Imperata cylindrica Panicum dichotomiflorum Panicum repens Paspalum conjugatum	Rumput janggalan Rumput pangola Rumput grinting Ilalang bunga kuning Ilalang	10.54 - 1.33 1.20 5.97 2.74	6.67 19.90 - 4.96 7.82 7.92 -	- 16.49 - 11.71 1.11 -	17.9 - 13.1 35.1 - -
 13 14 15 16 17 18 19 20 21 22 23 	Poaceae Poaceae Poaceae Poaceae Poaceae Poaceae Poaceae Poaceae Poaceae Poaceae Poaceae	Axonopus compressus Brachiaria mutica Digitaria eriantha Cynodon dactylon Imperata brevifolia Imperata cylindrica Panicum dichotomiflorum Panicum repens Paspalum conjugatum Paspalum distichum	Rumput janggalan Rumput pangola Rumput grinting Ilalang bunga kuning Ilalang - Lempuyangan	10.54 - 1.33 1.20 5.97 2.74 5.62	6.67 19.90 - 4.96 7.82 7.92 - 23.05	- 16.49 - 11.71 1.11 - 30.04	17.9 - 13.1 35.1
12 13 14 15 16 17 18 19 20 21 22 23 24	Poaceae Poaceae Poaceae Poaceae Poaceae Poaceae Poaceae Poaceae Poaceae	Axonopus compressus Brachiaria mutica Digitaria eriantha Cynodon dactylon Imperata brevifolia Imperata cylindrica Panicum dichotomiflorum Panicum repens Paspalum conjugatum	Rumput janggalan Rumput pangola Rumput grinting Ilalang bunga kuning Ilalang - Lempuyangan	10.54 - 1.33 1.20 5.97 2.74	6.67 19.90 - 4.96 7.82 7.92 -	- 16.49 - 11.71 1.11 -	13.1 35.1 - -

Table 2. Continued

No.	Family	Scientific name	Indonesian name	Loc-1	Loc-2	Loc-3	Loc-4
26	Poaceae	Pennisetum purpureum	Rumput gajah	0.86	1.22	-	3.44
27 Poa	Poaceae	Saccharum spontaneum	Gelagah	-	0.88	1.01	0.94
		IVI total for grasses		200.00	200.00	200.00	200.00
D	Ferns						
1	Gleicheniaceae	Dicranopteris linearis	Paku garpu	-	164.14	-	96.56
2	Lycopodiaceae	Lycopodiella cernua	Paku kawat	-	-	-	9.61
3	Lygodiaceae	Lygodium scandens	Paku ribu-ribu	200.00	-	-	8.38
4	Nephrolepidaceae	Nephrolepis sp.	-	-	-	-	18.25
5	Selaginellaceae	Selaginella doederleinii	Riyu-riyu, cakar ayam	-	35.86	-	67.20
		IVI total for ferns	•	200.00	200.00	0	200.00

1) Loc-1, Loc-2, Loc-3, Loc-4 = Location-1, Location-2, Location-3, Location-4

2) Plants planted purposely (woody plants were mentioned on the board which was stuck into the ground of the location, but no non-woody plant was)

3) The plant's name written on the board was the Indonesian name, including akasia and eukaliptus consisting of 2 species each.

4) No board was on Location-4.

5) The bold number is the highest IVI.

Plant species number varied according to the location and the growing stage (Figure 2). The number of species of Location 4 (64 species) was the highest of all locations, where the number of species in Location, Location 2, and Location 3 was 59, 58, and 54 species, respectively.

The plant species number in the reclaimed ex-coalmining area of PT Adaro Indonesia was relatively higher than the research results on the other coal mining areas. Akbar et al. (2005) identified 11-16 understorey and seedling species under stands growing on the reclaimed areas of two coalmining companies in South Kalimantan. Adman et al. (2012) recorded 58 plant species on the pre-coal-mining area in East Kalimantan. Solviana et al. (2012) found 6 seedling species and 43 sapling species on the pre-coal-mining area, but 5 seedling species and 10 sapling species on the post-coalmining area in West Sumatera. Hilwan et al. (2013) found 24 understorey plant species under 6 year stands; 22 species under Enterolobium cyclocarpum stand and 17 species under Samanea saman stand on the reclaimed coal mining land in East Kalimantan. Wiryono and Siahaan (2013) recorded 16 understorey plant species growing under 1.5 year old Gmelina arborea stand of the coal mining land. In spite of the different condition, approximately one year after the eruption of Mt. Merapi, Sutomo and Fardila (2013) found 72 species in the burnt site and 79 species in the unburnt site.

The plant species can grow and develop on the reclaimed land, because their seeds, rhizomes, or seedlings are supposed to be present or dormant on the surface and in the top soil. Those grow slowly as top soil is returned to the excoal-mining area. If the environment supports, they will form the complete individuals and even simultaneously a forest ecosystem. Gulshan *et al.* (2013) state that soil seed bank reserves viable seeds present on the surface and in the soil and provides an immediate and main source of propagules for recruitment after disturbance. Zhang *et al.* (2013) conclude that firstly, plantation soil seed banks are the potential for regenerating understorey vegetation.

Secondly, they are dispersed to other locations after the seeds or the seedlings are transported by abiotic componentssuch as wind and water. The plants which seeds are dispersed by wind are *Mikania* (ISSG 2005; Tripathi *et al.* 2012), *Saccharum* (Mani 2013), and *Imperata* (Yager *et al.*

2011). Water flow can disperse seeds of *Acacia mangium* (Suyanto & Soendjoto 2007), *Cyperus rotundus* (ISSG 2009), and *Eleocharis dulcis* (LRC 2013).

Thirdly, they are dispersed after being transported by human activities and by animals which have high mobility, such as insects, birds, and mammals. Fruits of *Melastoma*, *Ficus, Vitex*, and grasses are diets for birds, whereas those of *Trema* and *Passiflora* are diets for small mammals. Seeds are dispersed to other locations by frugivore birds, such as *Pycnonotus* (Spiegel & Nathan 2007; Kunz *et al.* 2008; Kerdkaew *et al.* 2014) through faeces or vomit. In Nigeria, seeds of *Ageratum conyzoides, Amaranthus* spp., *Centrosema pubescens*, and *C. rotundus* are disseminated to other areas through the faeces of ruminant animals (Jolaosho *et al.* 2006).

Based on dispersal mechanism, vegetation surrounding the mining land, the land where top soil and overburden are piled temporarily, should be in a good condition. The vegetation could be a source of both seeds and seedlings. According to Boer (2009), the primary forest surrounding the reclaimed land is a source of species which plays an important role for succession and accelerates the growth of plants on the area. Widyati (2011) stated that the healthy forest could be developed to produce seeds of hyperaccumulator plants for neutralizing toxic metals ofex-coalmining area.

The development of plant Some planted plants were not recorded on the locations because of three causing factors. Firstly, the plant died or did not grow, because it was not able to adapt to the reclaimed land which was marginal. It was no cover crop, lack of organic matter, and lack of nutrient. The health of plant would be disturbed, if land nutrients, i.e. N, P, K, and Ca, reduce (Setiadi & Adinda 2013). Lack of P constrains the development of new plant species or natural succession (Yassir & Omon 2003). Secondly, there was no plant on the sampling plot/square. Plant could be present, but it was on outside plot/square. Thirdly, plant was recorded with other name, because it was morphologically similar (particularly in seedling or sapling) to other plant which was known by a researcher.

On the other hand, a lot of plant species growing naturally

were able to grow and develop in less than 2 years after reclamation and re-vegetation. Even on the suitable location, those were most noticeable on the location as shown with the highest IVI (Table 2). The predominating plant differed according to the successional stage and the location. The predominant plant of Location-1 was *Cassia siamea* as woody plants, *Crotalaria micans* as herbs, *Cyperus difformis* as grasses, and *Lygodium scandens* as ferns. On Location-2, the predominant plants in accordance with the successional stage were respectively *Paraserianthes falcataria*, *Pueraria phaseoloides*, *Paspalum distichum*, and *Dicranopteris linearis*. On Location-3, the plants were *Sesbania grandiflora*, *C. micans*, *P. distichum*, and on Location-4, the plants were *Leucaena glauca*, *Melastoma affine*, *E. dulcis*, *D. linearis*. There was no fern on Location-3.

In general, the reclamation area is categorized as a marginal land due to various limiting factors for biomass production such as low soil pH, very low P_2O_5 , and high Al saturation (Table 3). However, the soil is potentially good

enough to supply water and air for root growth as indirectly showed by its soil texture of loam.

Many plants growing naturally are positive for land surface covered and protected from rainfall which can easily break the soil to be smaller particles and transport them to a lower area. Both the physical and the chemical properties of lands are getting better. The bond of soil particles will be strong so that erosion reduces. The plants provide the various organic matters with various concentrationsas a result the land fertility improves.

The variety of plants triggers the variety of micro-climate under the plants and accelerates the animal biodiversity. The vegetation development is influenced by duration of ex-tinmining and the changes of soil both physical and chemical properties determine biodiversity of soil namely mesofaunas and macrofaunas (Hilwan & Handayani 2013). The longer age of vegetation is the more increase of organic matter and the Collembola's density (Nurtjahya *et al.* 2007). As vegetation is near 3 years old, the soil biology is getting

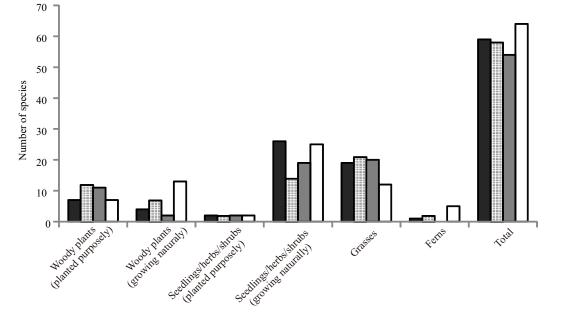


Figure 2 The number of plant species in each location. Location 1 (**□**), Location 2 (**□**), Location 3 (**□**), Location 4 (**□**).

Depth	Location	Texture			C-org	N-tot	рН	P_2O_5	Cation Exchange Capacity	Al ³⁺ exchangeable
1		Sand (%)	Silt (%)	Clay (%)	%	%		ppm	cmol (+) kg	cmol (+) kg
0-5 cm	1	44	29	27	1,85	0,15	4,7	3,6	5,49	0,20
	2	26	42	32	2,87	0,20	4,3	4,6	9,79	1,73
	3	51	23	26	3,21	0,26	4,8	2,1	9,94	0,30
	4	51	26	23	1,48	0,18	4,3	2,7	4,88	1,00
5-20 cm	1	46	34	20	1,36	0,11	4,4	4,4	7,00	3,26
	2	26	39	35	1,65	0,16	4,3	2,3	6,52	0,48
	3	35	28	37	2,50	0,17	6,0	3,0	10,61	0,00
	4	57	17	26	0,81	0,10	4,6	2,3	4,71	0,68

Table 3 Soil properties of each location

Note: Soil samples collected by QHSE PT Adaro Indonesia in 2014

better; worms (*Lumbricus* sp.), termites (*Macrotermus* sp.), and ants are present (Yassir *et al.* 2011).

However, plant species developing nearly 2 years after revegetation actually have not completely covered the area. Some parts of the reclaimed land were not covered. Plants, even understorey could not able to cover the area because of top soil which was not scattered evenly or not sufficiently enough to cover the surface of land. Top soil was also getting thinner and thinner then it was soon unavailable on the land, because it was eroded during the land open. The erosion paths were extremely obvious, moreover on the slope.

Few plants are able to live in or adapt to the marginal land. Some of such pioneer plants are *Macaranga trichocarpa*, *Homalanthus populneus*, *Mallotus paniculatus*, and *Trema orientalis* (Kiyono & Hastaniah 2000), *Macaranga gigantea* and *M. hypoleuca* (Edwar *et al.* 2011), *Calliandra callothyrsus* (Darmawan & Anggraeni 2011; Mukhtar & Heriyanto 2012), *Acacia mangium* (Krisnawati *et al.* 2011a), *P. falcataria* (Krisnawati *et al.* 2011b), *Vitex pinnata* (Nugroho & Adman 2011; Mukhtar & Heriyanto 2012), *Hevea brasiliensis* (Tistama *et al.* 2009; Tjahyana & Ferry 2011), and *M. gigantea* (Adman *et al.* 2012). Those plants found in the sampling plots/squares grew naturally, except *C. callothyrsus* and *P. falcataria* including *H. brasiliensis* which were proposely planted *and* found on Location 2 but in a single individual.

Other identified plants were *Nepenthes mirabilis* and *Jatropha curcas*. The *Nepenthes* grew naturally on Location 4 and *Jatropha* was planted on Location 3. However, both of plants were outside of the sampling plots squares⁻¹. A lot of *Nepenthes* were found in an area which was lack of nutrient (N, P, K), acidic soil (pH 2–4.5), and high humidity (Ellison & Gotelli 2001; Mansur 2006; Mardhiana *et al.* 2012). *Jatropha* is a pioneer plant and able to adapt to the environment which is ex-tin-mining land (Gedoan *et al.* 2011).

Land rehabilitation and re-vegetation remain necessary, particularly for opening spots of the reclaimed land. Land rehabilitation is directed to optimize top-soil availability, improve nutrient concentration or soil fertilization, and minimize erosion. The thickness of top soil in a reclaimed land should be more than 20 cm (Subowo 2011). The land fertility should be improved by fertilizing, liming, scattering organic fertilizer (Subowo 2011; Yassir *et al.* 2011), and increasing organic matter (Hadi & Sudiharto 2004; Subowo 2011).

Revegetation is directed to accelerate land covering, accelerate the plant growth, increase the species diversity, and conserve the local species, so land supports many important purposes. Oxygen cyclic operates and then oxygen is obtained chiefly and easily. There are potential plants functioning as hyper-accumulator and playing a role in phyto-remediationsuch as *Ipomoea* sp., *Azolla*, and *Limnocharis flava* for accumulating Pb (Juhaeti *et al.* 2005); and Brassicaceae family for accumulating more than one toxic metal (Gratao *et al.* 2005). In addition, the area could be developed as a habitat for many mammals (Rustam & Boer 2007), orangutan and birds (Puslitbanghutka 2009). In East Kalimantan Province, the reclaimed coal mining land which

was revegetated in 16 years ago forms forest ecosystem supporting *Pongo pygmaeus*, the biggest non-human primate in Indonesia (Mukhtar & Heriyanto 2012). The similar case happens in South Kalimantan Province. The coal mining land of PT Adaro Indonesia (Paringin Site) that had also been reclaimed and re-vegetated in more than 16 years ago becomes a suitable habitat for proboscis monkey *Nasalis larvatus*, the non-human primate which is endemic to Borneo (Soendjoto & Gunawan 2012) and 69 avifauna species as well (Soendjoto & Riefani 2014).

Conclusion

There were 107 plant species growing on the reclaimed coal mining land in less than 2 years after re-vegetation. Eighteen of them were purposely planted, but others were grown naturally or as natural regeneration. The number of both plant species and the predominant species is varied according to the location and the growing stage.

References

- Adman B, Hendrarto B, Sasongko DP. 2012. Pemanfaatan jenis pohon lokal cepat tumbuh untuk pemulihan lahan pascatambang batubara (Studi kasus di PT Singlurus Pratama, Kalimantan Timur). *Jurnal Ilmu Lingkungan* 10:19–25.
- Akbar A, Priyanto E, Basiang HA. 2005. Potensi tanaman revegetasi lahan reklamasi bekas tambang batubara dalam mendukung suksesi alam. *Jurnal Penelitian Hutan Tanaman* 2:131–140.
- Boer C. 2009. Variety of avifauna on land ex-gold mining PT Kelian Equatorial Mining West Kutai, East Kalimantan. *Jurnal Manajemen Hutan Tropika* 15:54–60.
- Darmawan UW, Anggraeni I. 2011. Serangga hama yang berasosiasi dengan kaliandra (*Calliandra callothyrsus*) dan aspek pengendaliannya. *Mitra Hutan Tanaman* 6:57–64.
- Edwar E, Hamidy R, Siregar SH. 2011. Composition and structure of pioneer tree regeneration based on soil types in Siak Regency. *Jurnal Ilmu Lingkungan* 5:149–167.
- Ellison AM, Gotelli NJ. 2001. Evolutionary ecology of carnivorus plants. *Trends in Ecology and Evolution* 16:623–629. http://dx.doi.org/10.1016/S0169-5347(01)02269-8.
- Gedoan SP, Hartana A, Hamim, Widyastuti U, Sukarno N. 2011. The growth of castor oil plant (*Jatropha curcas* L.) on the posttin-mining land in Bangka provided with organic fertilizer. *Jurnal Ilmiah Sains* 11:181–190.
- Gratao PL, Prasad MNP, Cardoso PL, Lea PJ, Azevedo RA. 2005. Phytoremediation: green technology for the clean up of toxic metals in the environment. *Brazilian Journal* of Plant Physiology 17:823–830. http://dx.doi.org/ 10.1590/S1677-04202005000100005.

Gulshan AB, Dasti AA, Mahmood S, Hussain S, Atta I. 2013.

Role of soil seed bank in pattern of species distribution along the aridity gradient by using the technique of multivariate analysis. *ARPN Journal of Agricultural and Biological Science* 8:13–23.

- Hadi H, Sudiharto. 2004. Pengembangan perkebunan karet di daerah sekitar tambang batubara: Kasus di Kabupaten Tabalong Kalimantan Selatan. *Warta Perkaretan* 23:28–36.
- Hilwan I, Handayani EP. 2013. Diversity of mesofauna and macrofauna of soil at tin post-mined area in Belitung Residence, Province of Bangka-Belitung. *Jurnal Silvikultur Tropika* 4:35–41.
- Hilwan I, Mulyana D, Pananjung WG. 2013. The species diversity of ground cover at sengon buto (*Enterobilium* cyclocarpum Griseb.) and trembesi (*Samanea saman* Merr.) plantation in PT Kitadin's Post Mining Land, Embalut, Kutai Kartanagara, East Borneo. Jurnal Silvikultur Tropika 4:6–10.
- ISSG [Invasive Species Specialist Group]. 2005. *Mikania micrantha* (vine, climber). http://www.issg.org/ database/species/ecology.asp?si=42. [29 April 2014].
- ISSG [Invasive Species Specialist Group]. 2009. *Cyperus rotundus* (sedge). http://www.issg.org/database/ species/ecology.asp?si=1448&lang=EN. [10 May 2014].
- Jolaosho AO, Olanite JA, Onifade OS, Oke AO. 2006. Seed in the faeces of ruminant animals grazing native pastures under semi-intensive management in Nigeria. *Tropical Grasslands* 40:79–83.
- Juhaeti T, Syarif F, Hidayati N. 2005. Inventarization of potential plant for phytoremediation on degraded land and water mined *Biodiversitas* 6:31–33. http://dx.doi. org/10.13057/biodiv/d060106.
- Kerdkaew T, Gale GA, Bumrungsri S. 2014. Preliminary diet analysis reveals the dispersal of an exotic plant by two native Bulbuls in an early successional habitat, Krabi, Southern Thailand. *Tropical Natural History* 14(1):35-42.
- Kiyono Y, Hastaniah. 2000. The role of slash-and-burn agriculture in transforming dipterocarp forest into Imperata grassland. In: Rainforest Ecosystems of East Kalimantan: El Nino, Drought, Fire, and Human Impacts. Tokyo: Springer-Verlag. pp 200–208.
- Krisnawati H, Kallio M, Kanninen M. 2011a. Acacia mangium Willd: Ekologi, Silvikultur dan Produktivitas. Bogor: CIFOR.
- Krisnawati H, Varis E, Kallio M, Kanninen M. 2011b. Paraserianthes falcataria (L.) Nielsen: Ekologi, Silvikultur dan Produktivitas. Bogor: CIFOR.
- Kunz BK, Hovestadt T, Linsenmair KE. 2008. Variation of dispersal agents? Frugivore assemblages and fruit

handling in a typical, bird-dispersed' tree (*Lannea acida*, Anacardiaceae). *Ecotropica* 14: 101–112

- LRC [Landcare Resource Centre]. 2013. *Aquatic weeds and native substitutes. Landcare Fact Sheet No.* 7. Teralba: Landcare Resource Centre.
- Mani, S. 2013. Saccharum spontaneum. In: IUCN 2013. IUCN Red List of Threatened Species. Version 2013.2. www.iucnredlist.org. [29 April 2014].
- Mansur M. 2006. *Nepenthes, Kantong Semar yang Unik.* Depok: Penebar Swadaya.
- Mardhiana, Parto Y, Hayati R, Priadi DP. 2012. The characteristics and abundance of nepenthes of nutrient-poor habitats. *Jurnal Lahan Suboptimal* 1:50–56.
- Mukhtar AS, Heriyanto NM. 2012. Plant succession at ex coal mine area in East Kalimantan. Jurnal Penelitian Hutan dan Konservasi Alam 9:341–350.
- Nugroho AW, Adman B. 2011. Pertumbuhan tanaman jenis lokal pada lahan reklamasi tambang di Tenggarong Seberang, Kalimantan Timur. In: *Prosiding Seminar Hasil-hasil Penelitian BPTKSDA;* Balikpapan, November 3, 2011. pp 211–217.
- Nurtjahya E, Setiadi D, Guhardja E, Muhadiono, Setiadi Y. 2007. Collembola population in revegetated tin-mined lands in Bangka Island. *Biodiversitas* 8:309–313.
- Puslitbanghutka. 2009. Disain Restorasi Ekosistem Lahan Bekas Tambang Batu Bara PT Kaltim Prima Coal, Kalimantan Timur. Bogor: Pusat Penelitian dan Pengembangan Hutan dan Konservasi Alam, Badan Penelitian dan Pengembangan Kehutanan, Departemen Kehutanan.
- Rustam, Boer CD. 2007. The diversity of mamal species at rehabilitation area (ex-coal mining) PT. Kaltim Prima Coal Sangatta, East Kalimantan. *Rimba Kalimantan* 12:135–142.
- Setiadi Y, Adinda. 2013. Evaluation of growth in post-mining revegetation land PT. Vale Indonesia Tbk. Sorowako, South Sulawesi. *Jurnal Silvikultur Tropika* 4:19–22.
- Solviana, Mukhtar E, Chairul. 2012. Komposisi dan struktur seedling dan sapling pada lahan pra dan pasca tambang batubara PT SLN di Kabupaten Dharmasraya. *Jurnal Biologi Universitas Andalas* 1:123–131.
- Subowo G. 2011. Environment friendly open pit mining systems and reclamation post-mining efforts to improve the quality of land resources and soil biodiversity. *Jurnal Sumberdaya Lahan* 5:83–94.
- Sutomo, Fardila D. 2013. Floristic composition of groundcover vegetation after the 2010 pyroclastic fire on Mount Merapi. Jurnal Manajemen Hutan Tropika 19:85–93. http://dx.doi.org/10.7226/jtfm.19.2.85.

- Suyanto, Soendjoto MA. 2007. Invasi *Acacia mangium* ke Hutan Galam Suaka Margasatwa Pelaihari Tanah Laut. *Warta Konservasi Lahan Basah* 15:18–19.
- Tistama R, Siregar THS, Istianto, Munthe H, Nugroho PA. 2009. Usaha pemanfaatan lahan bekas tambang batubara untuk perkebunan karet. *Jerami* 2:46–51.
- Tjahyana BE, Ferry Y. 2011. Revegetasi lahan bekas tambang timah dengan tanaman karet (*Hevea brasiliensis*). In: *Prodising Seminar Nasional Inovasi Perkebunan*; Jakarta, October 14–16, 2011. pp 117–123.
- Tripathi RS, Khan ML, Yadav AS. 2012. Biology of *Mikania micrantha* H.B.K.: a Review. In: *Invasive Alien Plants: An Ecological Appraisal for the Indian Subcontinent*. Cambridge: CAB International. pp 99–107.
- Widyati E. 2011. Potensi tumbuhan bawah sebagai akumulator logam berat untuk membantu rehabilitasi lahan bekas tambang. *Mitra Hutan Tanaman* 6:46–56.
- Wiryono, Siahaan AB. 2013. Species composition of understory vegetation in coal mined land in Central

Bengkulu, Indonesia. Biodiversitas 14:31-36.

- Yager LY, Miller DL, Jones J. 2011. Woody shrubs as a barrier to invasion by cogongrass (*Imperata cylindrica*). *Invasive Plant Science and Management* 4:207–211. http://dx.doi.org/10.1614/IPSM-D-10-00052.1.
- Yassir I, Omon RM. 2003. Hubungan keanekaragaman jenis tumbuhan dengan sifat-sifat tanah pada lahan kritis di Samboja, Kalimantan Timur. *Rimba Kalimantan* 11:48–54.
- Yassir I, Widuri SA, Adman B. 2011. Karakteristik tanah di lahan bekas tambang batubara pasca kegiatan revegetasi di PT Kaltim Prima Coal, Kalimantan Timur. In: *Prosiding Seminar Hasil-hasil Penelitian BPTKSDA;* Balikpapan, November 3, 2011. pp 59–70.
- Zhang D, Zhang J, Yang W, Wu F, Huang Y. 2013. Plant and soil seed bank diversity across a range of ages of Eucalyptus grandis plantations afforested on arable lands. *Plant and Soil* 376:307–325. http://dx.doi.org/10. 1007/s11104-013-1954-z.